DEPARTMENT OF WATER RESOURCES

P.O. BOX 942836 SACRAMENTO, CA 94236-0001 (916) 653-5791

7/20/2022



Darla Guenzler, Ph.D., Executive Director Wildlife Heritage Foundation 563 Second Street, Suite 120 Lincoln, CA 95648

Dear Dr. Darla Guenzler:

The State of California Department of Water Resources (DWR) is proposing to implement the Yolo Bypass Salmonid Habitat Restoration and Fish Passage Project (Big Notch Project), which has been developed to improve fish passage and increase floodplain fisheries rearing habitat in the Yolo Bypass and the lower Sacramento River basin. The Big Notch Project will require flowage easements to be acquired over several properties.

The Yolo County records indicate that Wildlife Heritage Foundation holds a conservation easement identified as Document No. 2005-0023275 in the Official Records of Yolo County (attached) upon property identified as Yolo County Assessor's Parcel Nos. (APNs) 033-190-036, and -038, also known as DWR Parcel No. YBSH-149. DWR Parcel No. YBSH-149 is owned by Running W Land, LLC and is within the Big Notch Project area, and DWR is proposing to acquire a flowage easement over the entire property in conjunction with the Big Notch Project. A copy of DWR's easement deed including legal plat map depicting the area of Parcel No. YBSH-149 and a copy of the inundation modeling impact reports for these APNs are attached to this letter.

This Big Notch Project is needed because substantial changes have been made to the historical floodplain of California's Central Valley for water supply and flood control purposes. These activities have resulted in losses of rearing fish habitat, migration corridors, and food web production for fish, negatively affecting native fish species that rely on a floodplain habitat.

The restored habitat will support the growth of a healthy population of salmon and improve conditions for survival of the endangered Delta Smelt and Green Sturgeon native-fish species by improving migration pathways through the Sacramento River, the floodplains of the Yolo Bypass, and the Sacramento-San Joaquin Delta.

As part of DWR outreach activities, DWR has attempted to schedule a meeting with Wildlife Heritage Foundation to introduce the Project. To date, a meeting has not been able to be scheduled and DWR needs to move forward with its land acquisition process. DWR would still like to meet with the Wildlife Heritage Foundation and any public agencies that funded, or required for permitting, the conservation easement to discuss the Project and this specific acquisition. In addition, Wildlife Heritage Foundation may submit written comments on the acquisition, including identifying any potential conflict between the public use proposed for the property and the purposes and terms of the

Dr. Darla Guenzler 7/20/2022 Page 2

conservation easement, to DWR at the Post Office Box 942836, Sacramento, CA 94236-0001, Attn: Mr. Nathan Myhre, Associate Right of Way Agent, within 45 days from the date this notice.

As the easement holder, the California Code of Civil Procedure Section 1240.055 requires, under certain circumstances (see Code of Civil Procedure Section 1240.055(c)(2)[(A) and (B)]), that the Wildlife Heritage Foundation do the following within 15 days of receipt of this notice:

- (1) Forward a copy of this notice by first-class mail to each public entity that provided funds for the purchase of the easement or that imposed conditions on approval or permitting of a project that were satisfied, in whole or in part, by the creation of the conservation easement; and
- (2) Inform each public entity that it may also submit written comments, including identifying any potential conflict between the public use proposed for the property and the purposes and terms of the conservation easement, within 45 days from the date of this notice, and that any comments should be submitted to DWR at the address provided above; and
- (3) If forwarding this notice to another public entity (as stated above), please notify DWR of the entity name and contact information.

Thank you for your cooperation. If you have any comments or questions regarding the Big Notch Project or proposed acquisition, or if providing public entity contact information, you may contact me by telephone toll free at (800) 600-4397, directly at (916) 902-7547, by e-mail at Nathan.Myhre@water.ca.gov, or at the above address.

Sincerely,

Nathan Myline

Nathan Myhre Associate Right of Way Agent

Enclosures

- Conservation Easement
- Deed with legal plat
- Inundation modeling Exhibits

RECORDING REQUESTED BY AND WHEN RECORDED MAIL TO:

WILDLIFE HERITAGE FOUNDATION 725 Main Street, Suite 231 Woodland, CA 95695

YOLO Recorder's Office
Freddie Oakley, County Recorder
DOC- 2005-0023275-00

REGO BY WILDLIFE HERITAGE FOUNDATION
Wednesday, MAY 18, 2005 12:31:00
Ttl Pd \$40.00 Nbr-0000564793

FRT/R7/1-12

Space Above Line For Recorder's Use

CONSERVATION EASEMENT GRANT

THIS CONSERVATION EASEMENT GRANT is made this 30th day of March, 2005, by WILDLANDS, INC. ("Grantor"), in favor of the WILDLIFE HERITAGE FOUNDATION, a California Non-Profit corporation ("Grantee").

WITNESSETH:

WHEREAS, Grantor is the sole owner in fee simple of certain real property in the County of Yolo, State of California, more particularly described in Exhibit "A" attached hereto and incorporated by this reference (the "Property"): and

WHEREAS, the Property possesses wildlife and native habitat values (collectively, "conservation values") of great importance to Grantor, Grantee and the people of the State of California; and

WHEREAS, the State of California, Department of Fish and Game ("CDFG"), has, pursuant to the Fish and Game Code section 1802, jurisdiction over the conservation, protection, and management of fish, wildlife, native plants and the habitat necessary for biologically sustainable population of those species; and

WHEREAS, the United States Fish and Wildlife Service ("Service") is the Service within the United States Department of the Interior, which is authorized by Federal law to administer the Federal Endangered Species Act, 16 U.S.C. §§1531, et seq. (ESA), the Fish and Wildlife Coordination Act, 16 U.S.C. §§ 661-666c, and the Fish and Wildlife Act of 1956, 16 U.S.C. §§742(f), et seq.; and

WHEREAS, the Grantor, CDFG and the Service have executed the "Pope Ranch Conservation Bank Agreement" ("Bank Agreement"), which provides, among other things, for the creation of a conservation bank on the Property and the delivery of this Conservation Easement to provide protection, in perpetuity, for the federally listed – as "threatened" – Giant Garter Snake and its habitat with respect to the Property; and

WHEREAS, Grantor intends to convey to Grantee the right to preserve and protect the conservation values of the Property in perpetuity; and

ConsEasGrant-&Pope Rench

023275 HAY 188

31419°0018 30Mar05 JRJ



WHEREAS, Grantee agrees by accepting this grant to honor the intentions of Grantor stated herein and to preserve and to protect in perpetuity the conservation values of the Property in accordance with the terms of this Conservation Easement for the benefit of this generation and the generations to come;

NOW, THEREFORE, in consideration of the above and the mutual covenants, terms, conditions, and restrictions contained herein, and pursuant to the laws of California and Civil Code sections 815, et seq., Grantor hereby voluntarily grants and conveys to Grantee a conservation easement in perpetuity over the Property of the nature and character and to the extent hereinafter set forth ("Easement").

- 1. <u>Purpose</u>. It is the purpose of this Easement to assure that the Property will be retained forever in a natural condition and to prevent any use of the Property that will significantly impair or interfere with the conservation values of the Property. Grantor intends that this Easement will confine the use of the Property to such activities, including, without limitation, those involving the conservation and enhancement of native species and their habitat in a manner consistent with the habitat conservation purposes of this Easement and with the Pope Ranch Habitat Management Plan (the "Management Plan").
- 2. <u>Rights of Grantee</u>. To accomplish the purpose of this Easement, the following rights are conveyed to Grantee by this Easement:
 - (a) To preserve and protect the conservation values of the Property;
- (b) To enter upon the Property at reasonable times in order to monitor Grantor's compliance with and to otherwise enforce the terms of this Easement; provided that Grantee shall not unreasonably interfere with Grantor's use and enjoyment of the Property; and
- (c) To prevent any activity on or use of the Property that is inconsistent with the habitat conservation purposes of this easement and to require the restoration of such areas or features of the Property that may be damaged by any inconsistent activity or use.
- (d) Such mineral, air and water rights as may be required to preserve and protect and to sustain the biological resources of the easement lands. This Easement includes the transfer of Grantor's right, title and interest, if any, in and to any waters consisting of: (i) any riparian water rights appurtenant to the Property; (ii) any appropriative water rights held by Grantor to the extent those rights are appurtenant to the Property; (iii) any waters, the rights to which are secured under any contract between the Grantor and any irrigation or water district, to the extent such waters are customarily applied to the Property; and (iv) any water from wells that are in existence or may be constructed in the future on the Property or on those lands described as excepted from the Property in the legal description and that were historically used, by the Grantor, to maintain the Property in a flooded condition (collectively, "Easement Waters"). The Easement Waters are limited to the amount of Grantor's water reasonably required to preserve, protect and sustain the conservation values of the Property.
- (e) Such present and future development rights as may be required to preserve and protect and to sustain the biological resources of the easement lands.

ConsEasGrant-8/Pope Ranch

31419/0018 30Mar05 JRJ

-2-

023275 HAY 188



- 3. <u>Prohibited Uses</u>. Subject to the provisions of paragraph 4 of this Easement, any activity on or use of the Property inconsistent with the conservation purposes of this Easement is prohibited. Without limiting the generality of the foregoing, Grantor, its personal representatives, heirs, assigns, agents and potential future lessees are expressly prohibited from doing any of the following on the Property except as stated in the Management Plan:
 - (a) Erecting any building, billboard or sign;
- (b) Unseasonable watering, use of herbicides, rodenticides, mosquito abatement activities or weed abatement activities, incompatible fire protection activities and any and all other uses which may adversely affect the preservation purposes of this Easement;
- (c) Depositing of soil, trash, ashes, garbage, waste, bio-solids or any other material;
- (d) Excavating, dredging or removing of loam, gravel, soil, rock, sand or other material;
 - (e) Otherwise altering the general topography of the Property;
- (f) Removing, destroying or cutting of trees, shrubs or other vegetation, except as required for: (i) fire breaks; (ii) maintenance of existing foot trails or roads; or (iii) prevention or treatment of disease;
 - (g) Granting use of the land to any third party for off-road vehicle use;
- (h) Legally subdividing the Property, recording of a subdivision plan, partition or any other division of the Property into two or more parcels;
- (i) Paving or otherwise covering of the Property with concrete, asphalt or any other impervious paving material;
- (j) Transferring any appurtenant water right required to maintain and restore the biological resources of the Property; and
- (k) Granting surface entry for the exploration or extraction of minerals without approval by the Service.
- 4. <u>Grantor's Duties</u>. Grantor shall undertake all reasonable actions to prevent the unlawful entry and trespass by persons whose activities may degrade or harm the biological values of the Property. In addition, Grantor shall undertake all necessary actions to perfect Grantee's rights under paragraph 2 of this Easement, including, but not limited to, Grantee's water rights.
- 5. Reserved Rights. Grantor reserves to itself, and to its personal representatives, heirs, successors, and assigns, all rights accruing from its ownership of the Property, including the right to engage in or permit or invite others to engage in all uses of the Property that are not prohibited herein and are not inconsistent with the purpose of this Easement.

ConsEasGrant-8/Pope Ranch

31419/0018 30Mar05 JRJ

119

023275 HAY 18B

-3-

- Grantee's Remedies. If Grantee, CDFG, the Service or other interested parties determine that Grantor is in violation of the terms of this Easement or that a violation is threatened, Grantee shall give written notice to Grantor of such violation and demand corrective action sufficient to cure the violation and, where the violation involves injury to the Property resulting from any use or activity inconsistent with the purpose of this Easement, to restore the portion of the Property so injured. In any instance, measures to cure the violation shall be reviewed and approved by the Service and CDFG. If Grantor fails to cure the violation within thirty (30) days after receipt of notice thereof from Grantee, or under circumstances where the violation cannot reasonably be cured within a thirty (30)-day period, fail to begin curing such violation with the thirty (30)-day period, or fail to continue diligently to cure such violation until finally cured. Grantee may bring an action at law or in equity in a court of competent jurisdiction to enforce the terms of this Easement, to enjoin the violation, ex parte as necessary, by temporary or permanent injunction, to recover any damages to which it may be entitled for violation of the terms of this Easement or injury to any conservation values protected by this Easement, including damages for the loss of scenic, aesthetic, or environmental values, and to require the restoration of the Property to the condition that existed prior to any such injury. Without limiting Grantor's liability therefor, Grantee, in its sole discretion, may apply any damages recovered to the cost of undertaking any corrective action on the Property. If Grantee, in its sole discretion, determines that circumstances required immediate action to prevent or mitigate significant damage to the conservation values of the Property, Grantee may pursue its remedies under this paragraph without prior notice to Grantor or without waiting for the period provided for cure to expire. Grantee's rights under this paragraph apply equally in the event of either actual or threatened violations of the terms of this Easement, and Grantor agrees that Grantee's remedies at law for any violation of the terms of this Easement are inadequate and that Grantee shall be entitled to the injunctive relief described in this paragraph, both prohibitive and mandatory, in addition to such other relief to which Grantee may be entitled, including specific performance of the terms of this Easement, without the necessity of proving either actual damages or the inadequacy of otherwise available legal remedies. Grantee's remedies described in this paragraph shall be cumulative and shall be in addition to all remedies now or hereafter existing at law or in equity. Furthermore, the provisions of Civil Code sections 815, et seq., are incorporated herein by this reference and this grant is made subject to all of the rights and remedies set forth therein. If at any time in the future Grantor or any subsequent transferee uses or threatens to use such lands for purposes not in conformance with the stated conservation purposes contained herein, notwithstanding Civil Code sections 815, et seq., the California Attorney General, the Service, or third-party entities organized for conservation purposes have standing as interested parties in any proceeding affecting this Easement.
- 5.2. <u>Costs of Enforcement</u>. Any costs incurred by Grantee in enforcing the terms of this Easement against Grantor, including, without limitation, costs of suit and attorncys' fees, and any costs of restoration necessitated by Grantor's violation or negligence under the terms of this Easement shall be borne by Grantor.
- 5.3. <u>Grantee's Discretion</u>. Enforcement of the terms of this Easement shall be at the discretion of Grantee, and any forbearance by Grantee to exercise its rights under this Easement in the event of any breach of any term of this Easement by Grantor shall not be deemed or construed to be a waiver by Grantee of such term or of any subsequent breach of the same or any other term of this Easement or of any of Grantee's rights under this Easement. No

ConsEssGrant-& Pope Ranch

023275 MAY 18 的 30Mar05 JRJ

31419/0018 3... 0Mar05 JRJ delay or omission by Grantee in the exercise of any right or remedy upon any breach by Grantor shall impair such right or remedy or be construed as a waiver.

- 5.4. Acts Beyond Grantor's Control. Nothing contained in this Easement shall be construed to entitle Grantee to bring any action against Grantor for any injury to or change in the Property resulting from causes beyond Grantor's control, including, without limitation, impacts resulting from flood control maintenance of the Yolo Bypass as described in the Pope Ranch Conservation Bank Agreement pursuant to which this Easement has been granted, fire, flood, storm, and earth movement, or from any prudent action taken by Grantor under emergency conditions to prevent, abate, or mitigate significant injury to the Property resulting from such causes.
- 6. <u>Fence Installation and Maintenance</u>. Grantor shall install and maintain a fence around the easement area to protect the conservation purposes contained in this Easement.
 - 7. Access. This agreement does not convey a general right of access to the public.
- 8. <u>Costs and Liabilities</u>. Grantor retains all responsibilities and shall bear all costs and liabilities of any kind, including transfer costs, costs of title and documentation review, expenses incurred from DFG reviews, and costs related to the ownership, operation, upkeep, and maintenance of the Property.
- 8.1. <u>Taxes</u>. Grantor shall pay before delinquency all taxes, assessments, fees, and charges of whatever description levied on or assessed against the Property by competent authority (collectively, "taxes"), including any taxes imposed upon, or incurred as a result of, this Easement, and shall furnish Grantee with satisfactory evidence of payment upon request.
- 8.2. Hold Harmless. Grantor shall hold harmless, indemnify, and defend Grantee and its members, directors, officers, employees, agents, and contractors and the heirs, personal representatives, successors, and assigns of each of them (collectively, "Indemnified Parties"), from and against all liabilities, penalties, costs, losses, damages, expense, causes of action, claims, demands, or judgments, including, without limitation, reasonable attorneys' fees, arising from or in any way connected with: (a) injury to or the death of any person, or physical damage to any property, resulting from any act, omission, condition, or other matter related to or occurring on or about the Property, regardless of cause, unless due to the negligence of any of the Indemnified Parties; (b) the obligations specified in paragraphs 8 and 8.1; and (c) the existence or administration of this Easement.
- 8.3. <u>Condemnation</u>. The habitat conservation purposes are presumed to be the best and most necessary public use as defined at CCP section 1240.680 notwithstanding CCP sections 1240.690 and 1240.700.
- 9. Assignment. This Easement cannot be assigned, transferred or extinguished without prior written approval of CDFG. This Easement is transferable, but Grantee shall give Grantor, CDFG and the Service at least thirty (30) days' prior written notice of the transfer. Grantee may assign its rights and obligations under this Easement only to an organization that is: (a) approved by the Service; (b) a public agency or a qualified organization at the time of transfer under section 170(h) of the Internal Revenue Code of 1984, as amended (or any successor

ConsEas Grant-8 Pope Ranch

31419/0018 30Mar05 JRJ

023275 HAY 188



-5-

provision then applicable), and the applicable regulations promulgated thereunder; and, (c) authorized to acquire and hold conservation easements under Civil Code sections 815, et seq. (or any successor provision then applicable). As a condition of such transfer, Grantee shall require that the conservation purposes that this grant is intended to advance continue to be carried out and notice of such restrictions shall be recorded in the county where the property is located.

- 10. Subsequent Transfers. Grantor agrees to incorporate the terms of this Easement in any deed or other legal instrument by which they divest themselves of any interest in all or a portion of the Property, including, without limitation, a leasehold interest. Grantor further agrees to give written notice to Grantee, CDFG and Service of the intent to transfer of any interest at least fifteen (15) days prior to the date of such transfer. Grantee shall have the right to approve all subsequent transfers to insure that all subsequent claimants or transferees have notice of the included restrictions. The failure of Grantor to perform any act required by this paragraph shall not impair the validity of this Easement or limit its enforceability in any way.
- 11. <u>Estoppel Certificates</u>. Upon request by Grantor, Grantee shall, within fifteen (15) days, execute and deliver to Grantor any document, including estoppel certificate, which certifies Grantor's compliance with any obligation of Grantor contained in this Easement and otherwise evidences the status of this Easement as may be requested by Grantor.
- 12. <u>Notices</u>. Any notice, demand, request, consent, approval, or communication that either party desires or is required to give to the other shall be in writing and either served personally or sent by first-class mail, postage prepaid, addressed as follows:

To Grantor:

Wildlands, Inc.

3855 Atherton Road Rocklin, CA. 95765 Mr. Steve Morgan

Telephone: (916) 435-3555 Fax No. (916) 435-3556

To Grantee:

Wildlife Heritage Foundation 725 Main Street, Suite 231 Woodland, CA. 95695 Attn: Mr. Patrick Shea Telephone: (530) 666-3200

with a copy to:

CDFG: Legal Office State of California

Department of Fish and Game 1416 9th Street, 12th Floor Sacramento, California 95814 Telephone: (916) 654-3821

Fax No. (916) 654-3805

ConsEasGrant-& Pope Ranch

023275 HAY 188

31419/0018 30Mar05 JRJ



-6-

and to

State of California Regional Manager

California Department of Fish and Game

1701 Nimbus Road

Rancho Cordova, CA. 95670 Telephone: (916) 358-2898 Attn: Ms. Tina Bartlett

Environmental Specialist

Fax No. (916) 358-2912

To Service:

United States Fish and Wildlife Service Sacramento Fish and Wildlife Office

2800 Cottage Way, W2605 Sacramento, California 95825

Attn: Field Supervisor Telephone: (916) 414-6600 Fax No. (916) 414-6712

or to such other address as either party from time to time shall designate by written notice to the other.

- 13. Recordation. Grantor shall submit an original, signed and notarized Conservation Easement Grant to Grantee and Grantee shall promptly record this instrument in the official records of Yolo County, California, and immediately notify the Grantor and the Service through the mailing of a confirmed copy of the recorded Easement. Grantee may re-record it at any time as may be required to preserve its rights in this Easement.
- 14. <u>Funding</u>. Grantor will provide funding to Grantee for the perpetual maintenance of the Easement and long-term management of the Property in accordance with the Bank Agreement. Funding shall be transferred to the appropriate transferree or assignee if the Easement is assigned or transferred.
- 15. Additional Easements. Grantor shall not grant any additional easements, rights-of-way, or other interests in the Property, other than a fee or leasehold interest, undivided interest or security interest (mortgage or deed of trust), or grant or otherwise transfer to any other person or entity or to other lands or otherwise abandon or relinquish any waters associated with the Property without the prior written authorization of Grantee, the Service and CDFG. Such authorization will be given unless the Service and CDFG determine that the proposed interest or transfer will interfere with the use of the Property as habitat. This paragraph shall not prohibit the transfer of a fee title or leasehold interest in the Property that is subject to the terms of this Easement. This paragraph shall also not prohibit the granting of future compatible utility easements, as authorized by the Service and CDFG.

ConsEasGrant-& Pope Ranch

023275 HAY 188

31419 0018 30Mar05 JRJ

•7•

General Provisions.

- (a) <u>Controlling Law</u>. The interpretation and performance of this Easement shall be governed by the laws of the State of California, the federal Endangered Species Act, and other applicable federal laws.
- (b) <u>Liberal Construction</u>. Any general rule of construction to the contrary notwithstanding, this Easement shall be liberally construed in favor of the grant to effect the purpose of this Easement and the policy and purpose of Civil Code sections 815, et seq. If any provision in this instrument is found to be ambiguous, an interpretation consistent with the purposes of this Easement that would render the provision valid shall be favored over any interpretation that would render it invalid.
- (c) <u>Severability</u>. If any provision of this Easement, or the application thereof to any person or circumstances, is found to be invalid, the remainder of the provisions of this Easement, or the application of such provision to persons or circumstances other than those as to which it is found to be invalid, as the case may be, shall not be affected thereby.
- (d) <u>Entire Agreement</u>. This instrument sets forth the entire agreement of the parties with respect to the Easement and supersedes all prior discussions, negotiations, understanding, or agreements relating to the Easement, all of which are merged herein.
- (e) <u>No Forfeiture</u>. Nothing contained herein will result in a forfeiture or reversion of Grantor's title in any respect.
- (f) <u>Successors</u>. The covenants, terms, conditions, and restrictions of this Easement shall be binding upon, and inure to the benefit of, the parties hereto and their respective personal representatives, heirs, successors, and assigns and shall continue as a servitude running in perpetuity with the Property.
- (g) <u>Captions</u>. The captions in this instrument have been inserted solely for convenience of reference and are not a part of this instrument and shall have no effect upon construction or interpretation.
- (h) <u>Counterparts</u>. The parties may execute this instrument in two (2) counterparts, which shall, in the aggregate, be signed by both parties; each counterpart shall be deemed an original instrument as against any party who has signed it. In the event of any disparity between the counterparts produced, the recorded counterpart shall be controlling.
- (i) <u>Third-Party Beneficiary</u>. Grantor and Grantee acknowledge that the Service and CDFG are third-party beneficiaries of this Easement with the right of access to the Easement Property and the right to enforce all of the provisions of this Easement.

ConsEasGrant-8/Pope Ranch

31419/0018 30Mar05 JRJ

Amendment. This Easement may be amended by Grantor and Grantee only by mutual written agreement. Any such amendment shall be consistent with the purposes of this Conservation Easement and shall not affect its perpetual duration. Any such amendment shall be recorded in the official records of Alameda County, State of California.

IN WITNESS WHEREOF Grantor and Grantee have entered into this Easement the day and year first above written.

GRANTOR:

WILDLANDS, INC. 3855 Atherton Road Rocklin, CA 95765

Asset Manager

GRANTEE:

WILDLIFE HERITAGE FOUNDATION, a California nonprofit

Approved as to form.

DEPARTMENT OF FISH AND GAME

By:

ANN S. MALCOLM.

Deputy General Counsel

ConsEasGrant-8/Pope Ranch

023275 HAY 188

31419/0018 30Mar05 JRJ

-9-

STATE OF CALIFORNIA	3.55		
COUNTY OF PLACES	<u>2</u>), s		
On Nik // 2005, bef MARK HEINTZ,	ore me the undersigne	ed, a notary public, perso	nally appeared
personally knproved to me	own to me, or on the basis of satisfa	actory evidence	
to be the person whose name he executed the same in his person, or the entity upon be	authorized capacity, a	nd that by his signature o	on the instrument the
WITNESS my hand and offi	cial scal.		
Signature			TINA E. BANDY COMM. 81242010 Notary Public-Collection SACRAMENTO COUNTY My Coston, Eng. May 15, 2000
STATE OF CALIFORNIA)		
COUNTY OF Yolo) ss)		
On Amil 18 7005, before PATRICK SHEA,	ore me the undersigne	d, a notary public, perso	nally appeared
() personally kn (proved to me		ctory evidence	
to be the person whose name he executed the same in his a person, or the entity upon be	authorized capacity, a	nd that by his signature o	on the instrument the
WITNESS my fland and offi	cial seal.		
Signature / Mr	imiz)	

ConsEasGrant-&Pope Ranch

023275 HAY 18日 30

31419/0018 30Mar05 JRJ

10

Exhibit A to Conservation Easement Grant (Pope Ranch)

The Property subject to this Conservation Easement is described as follows:

Portions of the East one half of Section 32 and portions of the West half of Section 33, Township 7 North, Range 3 East, M.D.B.&M., Yolo County, California, being more particularly described as follows:

All of the Southeast one quarter of said Section 32, a portion of the Northeast one quarter of Section 32 and a portion of the West one half of Section 33, being more particularly described as follows:

BEGINNING at the Southwest corner of said Southeast one quarter of Section 32 and thence along the South line of Section 32, South 89'54'56" East, 2642.64 feet to the Southeast corner of said Section 32; thence along the South line of said Section 33, South 89'54'56" East 2642.64 feet to the Southeast corner of the said West half of Section 33, thence along the East line of said West half of Section 33, North 00'03'55" East 3523.97 feet; thence leaving said East line and following the centerline of the existing field ditches, North 89'47'17" West 1997.06 feet; thence South 00'01'41" East, 465.67 feet; thence South 89'39'48" West 3286.90 feet; said center extending into the Northeast one quarter of said Section 32 to a point on the West line of said Northeast one quarter; thence along the West line of said Northeast one quarter South 00'06'22" West 395.69 feet to the Southwest corner of said Northeast one quarter of Section 32; thence along the West line of said Southeast one quarter of Section 32; thence along the West line of said Southeast one quarter of Section 32, South 00'06'22" West 2637.28 feet to the point of beginning. Containing 391.31 acres.

EXCEPTING THEREFROM:

A 30-foot wide irrigation pipeline and access easement along the West side and South side of the Southeast one quarter of said Section 32, the West and South line of said 30-foot wide strip being more particularly described as follows:

BEGINNING at a point that bears North 00°06'22" East 50.00 feet from the Northwest corner of said Southeast one quarter of said Section 32, and thence from the true point of beginning, South 00°06'22" West 2687.28 feet to the Southwest corner of said Southeast one quarter; thence along the South line of said Southeast one quarter, South 89°54'56" East 120.00 feet to the terminus of said 30-foot wide easement.

ConsEasGrant-& Pope Ranch

Exhibit A Page 1

023275 HAY 188

31419 0018 30 Mar05 JRJ

ALSO EXCEPTING THEREFROM:

A 30-foot wide easement for drainage purposes across a portion of the East side of the West one half of said Section 33, the East line of said 30-foot wide easement being more particularly described as follows:

BEGINNING at a point on the said East line of the West one half of Section 33, said point bearing South 00'03'55" West 1762.68 feet from the Northeast corner of said West half of Section 33, and thence from the true point of beginning, South 00'03'55" West 3523.97 feet to the South terminus of said 30-foot wide easement.

Grantee shall have the right to access the Property over the following:

A 30-foot wide easement for ingress and egress, the West and South lines of said 30-foot wide easement being more particularly described as follows:

BEGINNING at the Northwest corner of above-said Section 32, Township 7 North, Range 3 East, M.D.B.&M., and thence along the West line of the said Northwest one quarter of Section 32, South 00°02'41" West 2634.06 feet to the Southwest corner of the Northwest corner of said Section 32, and thence along the South line of said Northwest one quarter, North 89'59'08" East 2645.72 feet to the terminus of said 30-foot wide easement.

ConsEasGrant-8 Pope Ranch

END OF DOCUMENT

Exhibit A Page 2

023275 HAY 188

31419/0018 30Mar05 JRJ

12

RECORDING REQUESTED BY

WHEN RECORDED MAIL TO:

DEPARTMENT OF WATER RESOURCES

Division of Engineering Real Estate Branch 1416 9th Street, Room 425 Sacramento, CA 95814

SPACE ABOVE THE LINE FOR RECORDER'S USE

APN: 033-190-036, 033-190-038

Project Yolo Bypass Salmonid Habitat Restoration & Fish Passage

Parcel No. YBSH-149

EASEMENT (TO THE STATE)

RUNNING W LAND LLC, a Delaware limited liability company, GRANTS to the STATE OF CALIFORNIA, its successors or assigns, hereinafter called STATE, an EASEMENT and right of way, upon, over, and across that real property in the County of Yolo, State of California, identified in the records of the Department of Water Resources as:

DWR Parcel No.	<u>Area</u>	<u>Estate</u>
YBSH-149	390.0 AC	Flowage Easement

Described as follows:

See EXHIBIT "A" attached hereto and made a part hereof.

(In the event of any discrepancy between the above identification and the real property described herein, the real property described will control.)

This Easement Deed is granted effective of the State of California's acceptance of this deed, by RUNNING W LAND LLC, a Delaware Limited Liability Company ("Grantor") to the Department of Water Resources of the State of California, a public agency, ("Grantee").

For good and valuable consideration, the receipt and sufficiency of which is hereby acknowledged, and pursuant to the laws of the State of California, Grantor grants and conveys to Grantee the perpetual right-of-way and easement in the real property ("Property") situated in the County of Yolo, State of California, more specifically described in Exhibit A, attached and incorporated by this reference, for the purposes of seasonal floodplain fisheries rearing habitat and fish passage in the Yolo Bypass.

Grantee has the right for the flowage of water over and upon the Property as may be required for the present and future permitted construction and operation of fish passage and floodplain restoration projects, including the right of access by authorized representatives of the Grantee. The flowage right includes the right to flow water and materials and by said flow erode; or place or deposit earth, debris, sediment, or other material.

The covenants, terms, conditions, and restrictions of this Easement shall be binding upon, and inure to the benefit of, the parties and their respective personal representatives, heirs, successors, and assigns, and shall constitute a servitude running in perpetuity with the Property.

Executed on				
GRANTOR	(S)			
STATE OF CALIFORNIA }				
,	SS			
County of				
County of				
On	, 20	, before me		
acknowledged to me that he	e/she/they exec	uted the san	who proved to s) is/are subscribed to the within the in his/her/their authorized capas), or the entity upon behalf of wh	acity(ies), and that by
Lertify under PENALTY O	F PFR.IURY und	der the laws	of the State of California that the	foregoing paragraph is
true and correct.	1 LINOTHI GIN		otary public or other officer compl	
WITNESS my hand and offi	icial seal	cert sigr atta	ificate verifies only the identity of the document to which this ce ched, and not the truthfulness, ac that document.	the individual who ertificate is
				_
[SEAL]		N	OTARY PUBLIC IN AND FOR THE STA	TE OF CALIFORNIA
(CERTIF	CATE OF ACC	EPTANCE,	GOVERNMENT CODE, SECTION	I 27281)
			by and through the Department of Water within deed and consents to the recordat	
IN WITNESS WHEREOF, I have h	nereunto set my han	d this	day of	, 20
		Ī	Director of Water Resources	
		I	Зу	
		-	Attorney in Fact	

EXHIBIT "A"

Υ	R	S	Н	_1	4	9
---	---	---	---	----	---	---

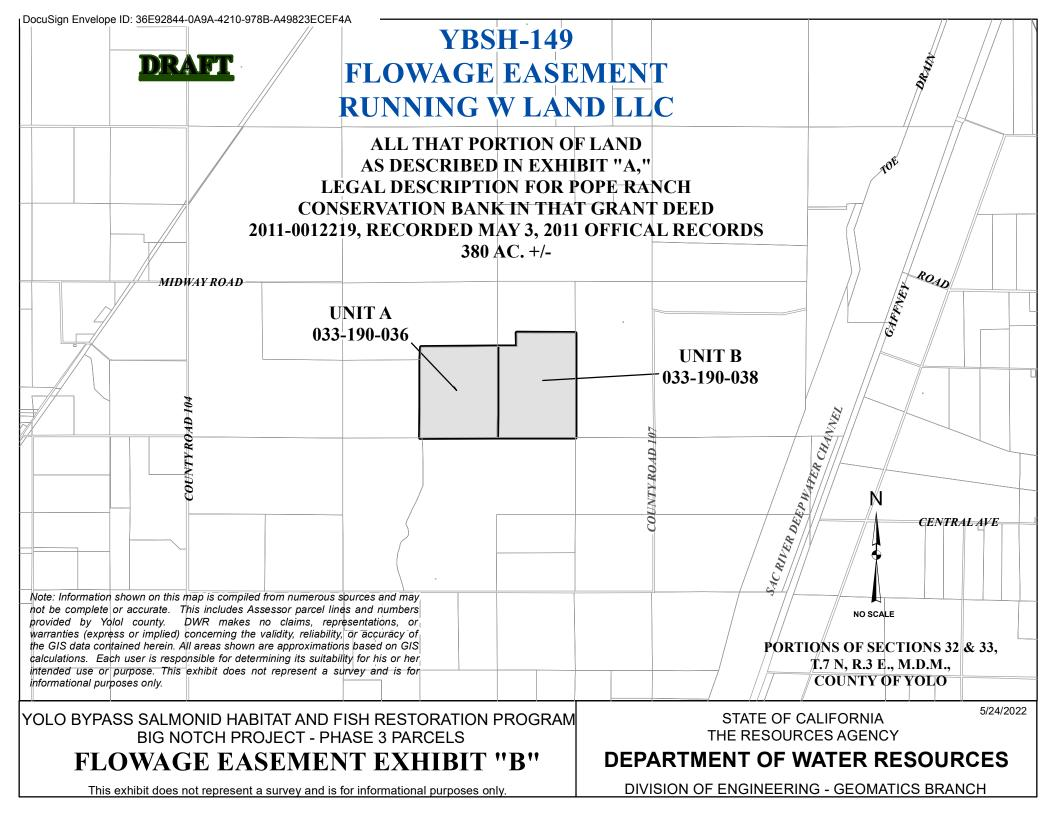
All that real property situated in portions of Sections 32 and 33, Township 7 North, Range 3 East, MDM, in the unincorporated area of the County of Yolo, State of California, described as follows:

All of that portion of land as described in Exhibit "A", Legal Description for Pope Ranch Conservation Bank, in that Grant Deed 2011-0012219, recorded May 3, 2011, Official Records of Said County.

As shown on EXHIBIT "B" attached hereto.

Containing 390.0 acres, more or less.

KRISTOPHER KLIMA, PLS



Yolo Bypass Big Notch Project

APN: 033-190-036

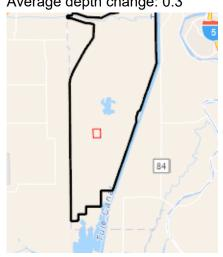
Owner: RUNNING W LAND, LLC

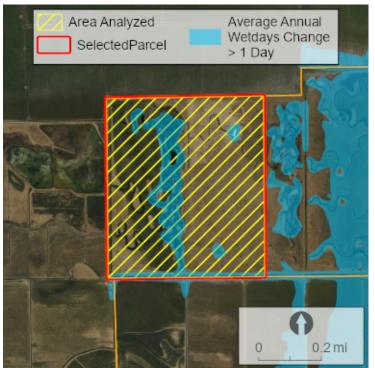
Parcel area: 184.8 acres Area within YB: 184.8 acres

Annual wetted-days

Current: 17.4 Project: 17.7 Change: 0.3

Average depth change: 0.3





					OF CALS					
Water	Last Da	y Wet¹	Wetd	lays¹	Average Depth (ft)					
Year	Current	Project	Current	Project	Daily Change ²	Current	Project			
1997	02-11	02-12	47	48	0.0	4.1	4.0			
1998	06-04	06-04	62	64	0.0	3.3	3.2			
1999	03-10	03-10	21	21	0.1	1.1	1.1			
2000	03-17	03-17	30	30	0.0	2.6	2.6			
2001			0	0	1.0	0.4	1.0			
2002	01-08	01-09	1	2	0.2	0.5	0.5			
2003			0	0	0.2	0.5	0.4			
2004	03-10	03-10	18	18	0.1	2.7	2.7			
2005	05-24	05-24	1	1	0.1	0.5	0.5			
2006	05-03	05-03	78	79	0.0	3.0	3.0			
2007			0	0	0.3	0.1	0.3			
2008			0	0	0.6	0.8	1.1			
2009			0	0	0.9	0.3	0.9			
2010			0	0	0.6	0.8	0.7			
2011	04-09	04-09	20	20	0.0	2.7	2.7			

CALIFORNIA DEPARTMENT OF WATER RESOURCES

0

0.0

0.2

0.2

		Monthly	Average								Monthly Average Percent Area (%)							
	Dept	h (ft)	Weto	days	Di	ry	< 6	in	6-12	2 in	12-1	8 in	18-2	4 in	24-3	6 in	>36	in
	Current	Project	Current	Project	Current	Project	Current	Project	Current	Project								
November	0.3	0.3	0.0	0.0	100.0	100.0	0.0	0.0	0.0	0.0	0.0	0.0	0.0	0.0	0.0	0.0	0.0	0.0
December	1.9	1.8	0.5	0.5	98.6	98.4	0.2	0.3	0.2	0.3	0.2	0.2	0.2	0.2	0.2	0.3	0.4	0.4
January	3.9	3.8	4.1	4.2	87.6	87.0	1.0	1.1	1.0	1.2	0.9	1.0	0.9	1.0	1.6	1.7	7.0	7.1
February	3.3	3.3	4.6	4.7	84.4	84.0	0.9	1.0	1.0	1.1	1.2	1.1	1.3	1.4	2.7	2.8	8.5	8.6
March	2.4	2.3	5.1	5.2	85.5	85.0	1.4	1.6	1.4	1.5	1.5	1.6	1.5	1.6	3.3	3.3	5.4	5.5
April	2.6	2.6	2.8	2.8	91.9	91.8	0.9	0.9	0.8	0.8	0.8	0.8	0.7	0.7	1.5	1.5	3.5	3.5
May	0.5	0.5	0.2	0.2	99.5	99.4	0.3	0.3	0.1	0.1	0.0	0.1	0.0	0.0	0.0	0.0	0.0	0.0
June	0.4	0.4	0.1	0.1	99.8	99.8	0.1	0.1	0.1	0.1	0.0	0.0	0.0	0.0	0.0	0.0	0.0	0.0

2012

All information provided by the Department of Water Resources made available to provide immediate access for the convenience of interested persons. While the Department of water Resources made available to provide immediate access for the convenience of interested persons. quarantee the accuracy, completeness, timeliness, or correct sequencing of the information. Neither the Department of Water Resources nor any of the sources of the information shall be responsible for any errors or omissions, or for the use or results obtained from the use of this information.

¹ Parcels are classified wet if 30% or more of a parcel area is wet to ignore shallow standing water

² Daily change is calculated for pixels and then averaged and may not be equal to project - current

Yolo Bypass Big Notch Project

APN: 033-190-038

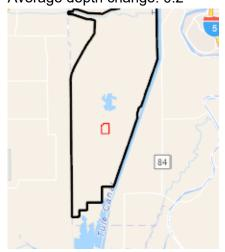
Owner: RUNNING W LAND, LLC

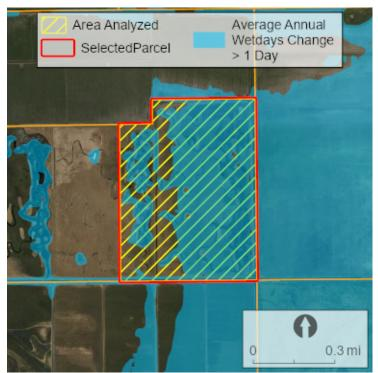
Parcel area: 206.5 acres Area within YB: 206.5 acres

Annual wetted-days
Current: 20.9

Project: 22.6 Change: 1.7

Average depth change: 0.2





					ST CAC		
Water	Last Da	y Wet¹	Wetd	lays¹	Average	Depth (ft	:)
Year	Current	Project	Current	Project	Daily Change ²	Current	Project
1997	02-14	02-16	51	54	0.1	5.0	4.9
1998	06-06	06-06	73	78	0.1	4.1	4.1
1999	03-14	03-15	31	32	0.1	1.9	1.9
2000	03-18	03-18	31	31	0.0	4.0	4.0
2001			0	0	0.7	0.5	0.7
2002	01-11	01-13	5	7	0.3	0.8	0.8
2003	01-20	01-21	5	8	0.3	0.6	0.6
2004	03-12	03-14	21	26	0.1	3.8	3.5
2005	05-25	05-26	2	3	0.1	0.9	0.9
2006	05-05	05-05	92	98	0.1	3.8	3.7
2007			0	0	0.2	0.1	0.3
2008			0	0	0.6	0.6	0.9
2009			0	0	0.6	0.3	0.6
2010			0	0	0.4	0.6	0.4

CALIFORNIA DEPARTMENT OF WATER RESOURCES

24

0

0.1

0.0

3.7

0.2

3.6

0.2

23

		Monthly	Average							Monthly Average Percent Area (%)								
	Depti	h (ft)	Weto	days	Di	Dry < 6 in			6-12 in 12-18 in			18-24 in		24-36 in		>36 in		
	Current	Project	Current	Project	Current	Project	Current	Project	Current	Project	Current	Project	Current	Project	Current	Project	Current	Project
November	0.2	0.2	0.0	0.0	100.0	100.0	0.0	0.0	0.0	0.0	0.0	0.0	0.0	0.0	0.0	0.0	0.0	0.0
December	2.7	2.4	0.6	0.8	97.8	97.1	0.3	0.5	0.2	0.4	0.2	0.3	0.2	0.3	0.4	0.5	0.8	0.9
January	4.6	4.3	4.9	5.5	84.2	82.0	1.1	1.7	1.0	1.4	0.9	1.3	1.0	1.2	1.9	2.2	9.9	10.1
February	4.4	4.2	5.2	5.6	81.7	80.4	1.0	1.3	8.0	1.2	0.7	0.9	0.8	0.9	2.0	2.0	13.1	13.3
March	3.2	3.1	6.3	6.8	80.2	79.0	1.4	1.8	1.6	1.8	1.6	1.8	1.5	1.6	2.9	3.0	10.8	11.0
April	3.5	3.5	3.2	3.2	89.2	89.1	0.8	0.9	8.0	0.8	0.8	0.8	0.8	8.0	1.6	1.6	5.9	6.0
May	1.0	1.0	0.4	0.5	98.4	98.2	0.4	0.5	0.4	0.4	0.3	0.3	0.3	0.3	0.1	0.1	0.1	0.1
June	0.8	0.8	0.2	0.2	99.2	99.1	0.3	0.3	0.2	0.2	0.2	0.2	0.1	0.1	0.1	0.1	0.0	0.0

2011

2012

04-11

04-11

All information provided by the Department of Water Resources made available to provide immediate access for the convenience of interested persons. While the Department of be reliable, human or mechanical error remains a possibility. Therefore, the Department does not guarantee the accuracy, completeness, timeliness, or correct sequencing of the information. Neither the Department of Water Resources nor any of the sources of the information shall be responsible for any errors or omissions, or for the use or results obtained from the use of this information.

¹ Parcels are classified wet if 30% or more of a parcel area is wet to ignore shallow standing water

² Daily change is calculated for pixels and then averaged and may not be equal to project - current

Status: Completed

Sent: 7/20/2022 3:10:05 PM

Sent: 7/20/2022 3:14:31 PM

Viewed: 7/20/2022 3:14:31 PM

Certificate Of Completion

Envelope Id: 36E928440A9A4210978BA49823ECEF4A

Subject: Please DocuSign: 126NM072022CP.docx, 2005-0023275.pdf, Running W Land (YBSH-149) Easement Deed....

FormID:

Source Envelope:

Document Pages: 23 Signatures: 1 **Envelope Originator:** Certificate Pages: 2 Initials: 0 Carlyn Pipkins

715 P Street AutoNav: Enabled

Envelopeld Stamping: Enabled Sacramento, CA 95814 Time Zone: (UTC-08:00) Pacific Time (US & Canada) Carlyn.Pipkins@water.ca.gov IP Address: 136,200,53,21

Record Tracking

Status: Original Holder: Carlyn Pipkins Location: DocuSign

7/20/2022 2:57:05 PM Carlyn.Pipkins@water.ca.gov

Pool: StateLocal Security Appliance Status: Connected

Storage Appliance Status: Connected Pool: Department of Water Resources Location: DocuSign

Signer Events Signature **Timestamp**

Nathan Myhre Sent: 7/20/2022 3:00:19 PM

Nathan Myline Viewed: 7/20/2022 3:09:55 PM Nathan.Myhre@water.ca.gov Department of Water Resources Signed: 7/20/2022 3:10:02 PM

Security Level: Email, Account Authentication Signature Adoption: Pre-selected Style (None) Using IP Address: 136.200.53.22

Electronic Record and Signature Disclosure:

Not Offered via DocuSign

In Person Signer Events Signature Timestamp

Editor Delivery Events Status Timestamp

Agent Delivery Events Status Timestamp

Intermediary Delivery Events Status Timestamp

VIEWED

COPIED

Timestamp Certified Delivery Events Status

Alejandra Lopez

Alejandra.Lopez@water.ca.gov Department of Water Resources

Security Level: Email, Account Authentication

Using IP Address: 136.200.53.21 (None)

Electronic Record and Signature Disclosure:

Not Offered via DocuSign

Carbon Copy Events Status Timestamp

Linus A. Paulus

Linus.Paulus@water.ca.gov

Manager, Acquisition and Appraisal Section

Department of Water Resources

Security Level: Email, Account Authentication

(None)

Electronic Record and Signature Disclosure:

Not Offered via DocuSign

Witness Events	Signature	Timestamp
Notary Events	Signature	Timestamp
Envelope Summary Events	Status	Timestamps
Envelope Sent	Hashed/Encrypted	7/20/2022 3:00:19 PM
Certified Delivered	Security Checked	7/20/2022 3:14:31 PM
Signing Complete	Security Checked	7/20/2022 3:10:02 PM
Completed	Security Checked	7/20/2022 3:14:31 PM
Payment Events	Status	Timestamps