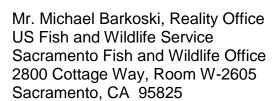
STATE OF CALIFORNIA - CALIFORNIA NATURAL RESOURCES AGENCY

DEPARTMENT OF WATER RESOURCES

P.O. BOX 942836 SACRAMENTO, CA 94236-0001 (916) 653-5791

7/14/2022



Mr. Craig Isola Sacramento NWR US Fish and Wildlife Service 752 County Road 99W Willows, CA 95988

Dear Messrs. Barkoski and Isola:

The State of California Department of Water Resources (DWR) is proposing to implement the Yolo Bypass Salmonid Habitat Restoration and Fish Passage Project (Big Notch Project), which has been developed to improve fish passage and increase floodplain fisheries rearing habitat in the Yolo Bypass and the lower Sacramento River basin. The Big Notch Project will require flowage easements to be acquired over several properties.

The Yolo County records indicate that the United States Fish and Wildlife Service (USFWS) holds a conservation easement on property identified as Yolo County Assessor's Parcel Nos. 033-220-058 and 033-220-061, also known as DWR Parcel No. YBSH-154. DWR Parcel No. YBSH-154 is owned by Mr. Martin Aroz and Mrs. Jean Aroz and is within the Big Notch Project area. DWR is proposing to acquire a flowage easement over the entirety of this property in conjunction with the Big Notch Project. A copy of DWR's easement deed including legal plat map depicting the area of DWR Parcel No. YBSH-154 and a copy of the inundation modeling impact report for this property are attached to this letter.

The Big Notch Project is needed because substantial changes have been made to the historical floodplain of California's Central Valley for water supply and flood control purposes. These activities have resulted in losses of rearing fish habitat, migration corridors, and food web production for fish, negatively affecting native fish species that rely on a floodplain habitat.

The restored habitat will support the growth of a healthy population of salmon and improve conditions for survival of the endangered Delta Smelt and Green Sturgeon native-fish species by improving migration pathways through the Sacramento River, the floodplains of the Yolo Bypass, and the Sacramento-San Joaquin Delta.



Messrs. Barkoski and Isola 7/14/2022 Page 2

As part of DWR outreach activities, DWR and USFWS previously met to introduce the Project to USFWS on February 19, 2021. Now that the Project is progressing into the land acquisition phase, DWR would like to discuss this specific proposed acquisition with you and any public agencies that funded, or required for permitting, the conservation easement. In addition, you may submit written comments on the acquisition, including identifying any potential conflict between the public use proposed for the property and the purposes and terms of the conservation easement, to DWR at the Post Office Box 942836, Sacramento, CA 94236-0001, Attn: Mr. Fahmi H. Kassis, Associate Right of Way Agent, within 45 days from the date this notice.

As the easement holder, the California Code of Civil Procedure Section 1240.055 requires, under certain circumstances (see Code of Civil Procedure Section 1240.055 (c)(2)[(A) and (B)]), that you do the following within 15 days of receipt of this notice:

- (1) Forward a copy of this notice by first-class mail to each public entity that provided funds for the purchase of the easement or that imposed conditions on approval or permitting of a project that were satisfied, in whole or in part, by the creation of the conservation easement; and
- (2) Inform each public entity that it may also submit written comments, including identifying any potential conflict between the public use proposed for the property and the purposes and terms of the conservation easement, within 45 days from the date of this notice, and that any comments should be submitted to DWR at the address provided above; and
- (3) If forwarding this notice to another public entity (as stated above), please notify DWR of the entity name and contact information.

Thank you for your cooperation. If you have any comments or questions regarding the Big Notch Project or proposed acquisition, or if providing public entity contact information, you may contact me directly via telephone at (916) 902-7021, toll free at 1-800-600-4397, by e-mail at Fahmi.Kassis@water.ca.gov, or at the address provided above.

Sincerely,

Falini kassis

Fahmi H. Kassis Associate Right of Way Agent

Enclosures: Conservation Easement

Deed with legal plat

- Inundation modeling information

RECORDING REQUEST OF First American Title

WHEN RECORDED MALE TO U.S. Fish and Wildlife Service Sacramento Realty Field Office 2800 Cottage Way, W2610 (kb) Sacramento, California 95825 YOLO Recorder's Office
Freddie Oakley, County Recorder
DOC— 2003—0030566—00
Root 183-First Recrican Title
Nedmosday, MRY 28, 2883 69:49:80
Itl Pd \$37.00 Nor-000404755
VRB/R6/1-11

SPACE ABOVE THIS LINE RESERVED FOR RECORDER'S USE

Conservation
GRANT OF EASEMENT



RECORDING REQUESTED BY AND WHEN RECORDED MAIL TO: U.S. Fish and Wildlife Service Sacramento Realty Field Office 2800 Cottage Way, W 2610 (kb) Sacramento, California 95825

UNITED STATES DEPARTMENT OF THE INTERIOR U.S. FISH AND WILDLIFE SERVICE

GRANT OF EASEMENT

GRANT OF EASEMENT, made between Hall-Mark Services, Inc., a California Corporation, hereinafter referred to as Grantor, and the UNITED STATES OF AMERICA and its assigns, hereinafter referred to as Grantee,

WHEREAS the Migratory Bird Conservation Act of February 18, 1929, (16 U.S.C. 715 et seq), as amended, and since August 1, 1958, authorizes the Secretary of the Interior to acquire certain lands or interests therein for waterfowl habitat;

AND ALSO WHEREAS, the easement interest rights in the following described lands are being acquired for administration by the Secretary of the Interior (Secretary) through the United States Fish and Wildlife Service, and the use, occupation and operation of the reservations retained herein shall be subordinate to and subject to such rules and regulations as may be prescribed by the Secretary governing the use, occupation, protection and administration of units of the National Wildlife Refuge System under and in compliance with provisions of Section 6 of the Migratory Bird Conservation Act of February 18, 1929 (45 Stat. 1222), as amended by Section 301 of the Refuge Revenue Sharing Act of June 15, 1935, (49 Stat. 381).

NOW THEREFORE, For and in consideration of Seventy-five Thousand Seven Hundred AND 00/100 DOLLARS (\$75,700.00), the Grantor hereby grants to the UNITED STATES OF AMERICA, Grantee, a perpetual conservation easement for the maintenance and use of the land and waters described below (hereinafter referred to as "Easement Lands" and "Easement Waters") for the management of migratory birds on the terms and conditions stated herein. There is included in this Grant of Easement a right of access by designated representatives of the U.S. Fish and Wildlife Service over any and all Easement Lands and those lands described as excluded from the Easement Lands described below, as reasonably necessary for the limited purposes of entering the Easement Lands to verify compliance by the Grantor with the terms and conditions of this easement and exercising Grantee's rights under this Grant of Easement. Said lands contains 68.79 acres, more or less, all being located in Yolo County, State of California, and being a part of the land described as follows:

North Central Valley WMA (436C)

Page 1 of 10



TRACT (436C):

Located in Township 6 North, Range 3 East, Mount Diablo Meridian

Parcel One: The North 30 acres of the Northeast quarter of the Southeast quarter of Section 9, Township 6 North, Range 3 East, MDB&M.

EXCEPTING THEREFROM all oil, gas, and other hydrocarbons in and under the above described property as excepted in the Deed executed by Fridolf Anderson, recorded April 20, 1959 in Book 571 of Official Records, at page 168, Yolo County Records. APN: 033-220-58-1

Parcel Two: The Northwest quarter of the Southeast quarter of Section 9, Township 6 North, Range 3 East, MDB&M., according to the official plat thereof.

Excepting Therefrom all oil, gas and other hydrocarbons, in and under the above described property, as excepted in the Deeds executed by Fridolf Anderson, recorded April 20, 1959 in Book 571 of Official Records at page 170.

Also Excepting Therefrom, a 1.21 acre exclusion, more or less, described as follows:

TRACT (436Cz-1):

Located in Township 6, North, Range 3 East, Mount Diablo Meridian:

A portion of said land describe. 23 follows:

Beginning at a property corner on the north-south centerline of Section 9, Township 6 North, Range 3 East marked by a 2" iron pipe, from which the north 1/4 corner of said Section 9 bears North 00°42'30" East, 2653.33 feet,

Thence, South 89°30'31" East, 201.37 feet, to a point from which a 2" iron pipe shown on an unrecorded survey performed by Raymond Dowell, L.S. 3932 in July 2001, bears South 89°30'31" East, 1118.30 feet, thence, South 14°25'43" West, 3.08 feet, to a 3 1/4" U.S. Fish and Wildlife Service aluminum cap marked "250, 2002" on a #5 rebar, thence, continuing South 14°25'43" West, 150.14 feet, to a 3 1/4" U.S. Fish and Wildlife Service aluminum cap marked "251, 2002" on a #5 rebar, thence, South 23°27'39" West, 68.87 feet, to a point, thence, South 32°59'19" West, 78.63 feet, to a point, thence, South 29°07'27" West, 64.10 feet, to a point, thence, South 07°57'55" West, 57.01 feet, to a 3 1/4" U.S. Fish and Wildlife Service aluminum cap marked "252, 2002" on a #5 rebar, thence, North 83°41'45" West, 40.34 feet, to a 3 1/4" U.S. Fish and Wildlife Service aluminum cap marked "253, 2002" on a #5 rebar, thence, continuing North 83°41'45" West, 18.49 feet, to a point on the north-south centerline of said Section 9, from which a #5 rebar bears South 00°41'10" West, 940 81 feet, thence, along said north-south

North Central Valley WMA (436C)

Page 2 of 10

centerline, North 00°41'10" East, 385.27 feet, to the point of beginning, containing 1.21 acres, more or less.

The above described excluded tract of land is delineated on a map tracing designated Hall-Mark (436Cz-1), bearing the date of November 15, 2002, of record in the files of the Department of the Interior. A print from that map tracing is attached hereto as Exhibit "2".

- 1. There are excepted and reserved from this Grant of Easement all minerals, including gas, oil, and other hydrocarbon substances, underlying the Easement Lands, and this Grant of Easement is subject to all existing easements and rights-of-way of record held by third parties, and to all outstanding mineral rights, including all oil and gas leases of record, held by third parties.
- 2. The Easement Waters consist of (i) any riparian water rights appurtenant to the Easement Lands, (ii) any appropriative water rights to the extent those rights are appurtenant to the Easement Lands, (iii) any waters, the rights to which are secured under contract between the Grantor and any irrigation or water district, to the extent such waters are customarily applied to the Easement Lands, and (iv) any water from wells that are in existence or may be constructed in the future on the Easement Lands or on those lands described as excepted from the Easement Lands in the legal description and that are capable of being used by the Grantor to maintain the Easement Lands in a flooded condition. The Easement Waters are limited to the amount of Grantor's water reasonably required to maintain the Easement Lands in a flooded condition to the elevation not to exceed the historical fall and winter seasonal level. Any survey undertaken in connection with the determination of flood elevation levels and measurement locations shall be at the option and expense of the United States.
- 3. (a) Grantors shall not (i) alter the existing topography of or cultivate agricultural crops on the Easement Lands, (ii) otherwise alter or use or permit the use by third parties of the Easement Lands for any purpose, including the exploration or development of any reserved minerals, or (iii) place any structures on the Easement Lands other than hunting blinds without the prior written authorization of Grantee given through the Fish and Wildlife Service. Such authorization will only be given if the Secretary or his designated representative determines that the proposed activity will not change the character of the Easement Lands or adversely affect the use of the Easement Lands as waterfowl habitat suitable for migratory birds.
- (b) Gran. ors and Grantee agree that the exploration, development, and production of reserved oil and gas deposits by Grantors or authorized third parties shall be considered compatible with maintenance and use of the Easement Lands and Waters for the management of migratory birds and shall be authorized by the Fish and Wildlife Service <u>provided</u> (i) all exploration and development operations and, in particular, all drilling and work over activities, are conducted after June 1st and prior to September 1st of each year and (ii) Grantee, through the Fish and Wildlife Service shall have the right to approve the locations and methods of all proposed exploration, development and production operations to insure such operations are carried out in a manner that is compatible with protection of Grantee's easement interest.

North Central Valley WMA (436C)

Page 3 of 10



- 4. The provisions of Paragraph 3 hereof shall not prohibit hunting or operation of a hunting club on the Easement Lands and such use shall be deemed to be consistent with maintenance of the Easement Lands as waterfowl habitat so long as such use is in accordance with all applicable state and federal laws and regulations regulating hunting on privately owned lands. In this connection, Grantors may take such actions as they may deem appropriate to improve the Easement Lands as waterfowl habitat and to facilitate the operation of any hunting club on the Easement Lands, including building or relocating blinds, excavating channels to blinds, irrigating vegetation, fertilizing, planting native trees and wetland vegetation, provided that such trees and vegetation are included on the Fish and Wildlife Service List of Approved Wetland Vegetation described in Exhibit 1 attached to and incorporated herein by reference, removing trees and vegetation to the extent they encroach on the open marsh and interfere with the use of the Easement Lands as waterfowl habitat, and removing brush to the extent it encroaches on dikes and impedes access thereto for hunting and maintenance purposes.
- Grantors are not obligated to take any action or to incur any expense related to the maintenance or restoration of the Easement Lands as waterfowl habitat. Nor are Grantors obligated to apply water to the Easement Lands or to maintain, repair, or construct any water distribution facilities to serve the Easement Lands. However, in any year that Grantors do not flood the Easement Lands in the customary manner to their historical hunting season level. Grantee shall have, at its sole discretion, the nonexclusive right and option, but not the obligation, to flood the Easement Lands from October 15th through March first of the following year. In this connection, Grantee shall have, at its sole discretion, the right and option, but not the obligation, to use any and all of the Easement Waters that Grantee deems suitable for waterfowl habitat purposes and to place on the Easement Lands and convey through Grantors' water distribution facilities any other waters Grantee may acquire or have available to it. In connection with any flooding done by Grantee pursuant to this paragraph, (i) Grantee shall have the right to make full use of Grantors' water distribution facilities, including both existing facilities and any facilities constructed in the future and including all water wells and pumps, to the extent those facilities are capable of serving the Easement Lands, on the condition that Grantee shall pay the expenses of operating Grantors' pumps, exclusive of maintenance costs, during any period of such use by Grantee, and (ii) Grantors shall pay any taxes, assessments, or other charges, excluding actual water costs, due to any water or irrigation district on account of the use by Grantee of Easement Water supplied by such district.
- 6. Grantor shall not grant any additional easements, rights-of-way, or other interests in the Easement Lands, other than a fee or leasehold interest, or grant or otherwise transfer to any other person or entity or to other lands or otherwise abandon or relinquish any Easement Waters without the prior written authorization of Grantee given through the U.S. Fish and Wildlife Service. Such authorization will be given unless the Secretary or his designated representative determines that the proposed interest or transfer will interfere with the use of the Easement Lands as waterfowl habitat suitable for migratory birds or interfere with the availability of Easement Waters for the Easement Lands. This paragraph shall not prohibit the transfer of a fee title or leasehold interest in the Easement Lands that is subject to the terms of this Grant of Easement.

North Central Valley WMA (436C)

Page 4 of 10



- 7. Upon acceptance of this Grant, the easement interest acquired by the United States shall become a component part of the National Wildlife Refuge System and shall be subject to those laws and regulations pertaining to the National Wildlife Refuge System that are applicable to the easement interests being acquired. Violation of those applicable laws and regulations may subject the violator to civil and/or criminal penalties. Laws and regulations that regulate conduct that does not affect the property interests conveyed to the United States through this Grant of Easement are not applicable. For example, regulations controlling hunting and fishing or any public use are not applicable since these rights have not been conveyed.
- 8. This Grant of Easement shall be binding upon, and shall inure to the benefit of, the Grantor, its successors and assigns and Grantee and its assigns.
- THIS GRANT OF EASEMENT IS MADE SUBJECT TO existing rights of way, of record or in use, for roads, pipelines, ditches, canals, conduits, telephone and electrical transmission lines, on, over and across said premises;
- 10. ALSO SUBJECT TO all covenants, terms and conditions, restrictions, drainage rights, agreements and permits of record or in use, and all outstanding mineral rights, including oil and gas leases of record, exceptions and reservations of record as of the date of recording herein.
- 11. This Grant of Easement imposes no other obligations or restrictions on the Grantor and neither they nor their successors, nor any other person or entity claiming under them, shall be in any way restricted from using all of the subject lands in the customary manner except as provided herein.
- 12. THIS GRANT is made in compliance with Yolo County Board of Supervisors Resolution No. 95-185, passed November 21, 1995, and shall not otherwise limit the control and management over resident wildlife species vested under law in the California Fish and Game Commission and the Department of Fish and Game.

HALL-MARK SERVICES, Inc.,

a California Corporation

BY: L.S.

Page 5 of 10

ACKNOWLEDGMENT

STATE OF Calcy.

COUNTY OF ACAD MINIST

on 3-// 2003, before me Onwal personally appeared

personally known to me (or proved to me on the basis of satisfactory evidence) to be the person whose name is subscribed to the within instrument and acknowledged to me that he executed the same in his capacity, and that by his signature on the instrument, the person, or the entity upon behalf of which the person acted, executed the instrument.

WITNESS my hand and official seal.

(SEAI

Notary Public



North Central Valley WMA (436C)

4

CERTIFICATE OF ACCEPTANCE State of California Government Code Section 27281

This is to certify that the Secretary of the Interior, acting by and through his authorized representative, the Senior Realty Officer, U.S. Fish and Wildlife Service, hereby accepts on behalf of the UNITED STATES OF AMERICA, the real property described in the within Grant of Easement and consents of recordation thereof.

Tate

Senior Realty Of ficer

U.S. FISH AND WILDLIFE SERVICE

EXHIBIT 1

The following list contains most of the plants considered desirable for waterfowl and other wildlife in the North Central Valley Wildlife Management Area. This list is not intended to be all-inclusive, and other species may be desirable under some circumstances. Plants not on this list may not be introduced on the Easement Land without written permission from the Grantee.

Scientific Name Common Name Aquatic-floating and submerged:

Lemna minor Duckweed
Potamogeton pectinatus Sego pondweed
Potamogeton species Other pondweeds
Zannichellia palustris Horned pondweed
Najas guadalupensis Southern naiad
Chara species Muskgrass

Aquatic-emergent:

Scirpus acutus Hardstem bulrush(tule)

Scirpus robustus
Scirpus fluviatilis
Carex species
Heleocharis palustis
Alkali bulrush
River bulrush
Sedges
Spike rush

Cyperus species Flat sedges (nutgrass)

Echinodorus berteroi Burhead

Sagittaria latifolia Wapato, duck potato

Sagittaria species Arrowhead
Typha species Cattails

Moist soil:

Echinochloa crusgalli Watergrass

Leptochloa fascicularis

Heleochloa schoenoides

Crypsis niliaca

Polygonum species

Ammannia coccinea

Paspalum distichum

Cynodon dactylon

Swamp timothy

Prickle grass

Smartweeds

Redstem

Joint grass

Bermuda grass

North Central Valley WMA (436C)

Page 8 of 10



EXHIBIT 1 Continued:

Scientific Name

Common Name Uplands:

Phalaris tuberosa var. stenoptera Phalaris tuberosa var. hirtiglumis Phalaris arundinacea Sorghum halepense Setaria species

Setaria species
Distichlis spicata

Apropyron elongatum
Melilotus species
Astragalus cicer
Lotus corniculatus

Harding grass Perla grass

Reed canary grass
Johnson grass
Bristle grass

Saltgrass

Tall wheatgrass

Sweetclovers
Cicer milkvetch
Birdsfoot trefoil

Trees, shrubs, and vines:

Salix gooddingii Salix hindsiana Populus fremontii Alnus rhombifolia

Elaeagnus angustifolia

Black willow

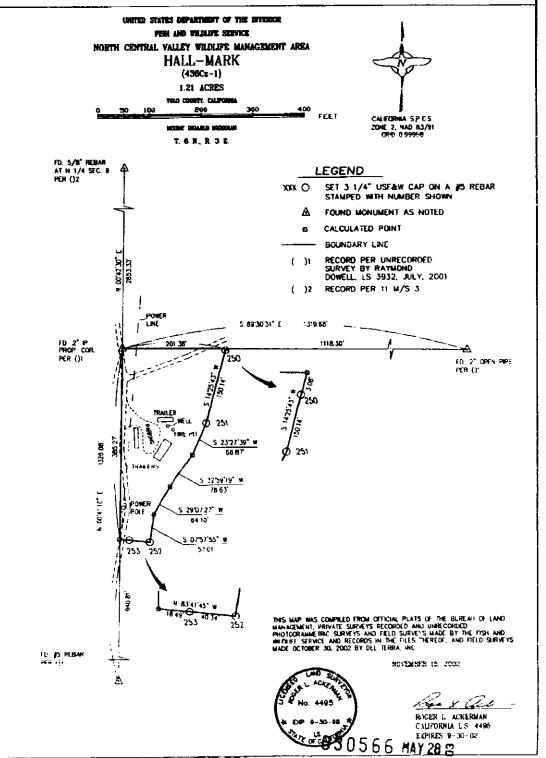
Sandbar willow Fremont cottonwood

White alder

Russian olive



EXRIBIT 2



RECORDING REQUESTED BY

WHEN RECORDED MAIL TO:

DEPARTMENT OF WATER RESOURCES

Division of Engineering Real Estate Branch 1416 9th Street, Room 425 Sacramento, CA 95814

APN: 033-220-058, 033-220-061

SPACE ABOVE THE LINE FOR RECORDER'S USE

Project Yolo Bypass Salmonid Habitat Restoration & Fish Passage

Parcel No. YBSH-154

(TO THE STATE)

WE, MARTIN J. AROZ AND JOAN M. AROZ, AS CO -TRUSTEES OF THE MARTIN J. AROZ AND JOAN M. AROZ REVOCABLE LIVING TRUST, U/A DATED NOVEMBER 17, 1998, GRANT to the STATE OF CALIFORNIA, its successors or assigns, hereinafter called STATE, an EASEMENT and right of way, upon, over, and across that real property in the County of Yolo, State of California, identified in the records of the Department of Water Resources as:

DWR Parcel No.	<u>Area</u>	<u>Estate</u>
UNIT A	30.0 AC	Flowage Easement
UNIT B	40.0 AC	Flowage Easement

Described as follows:

See EXHIBIT "A" attached hereto and made a part hereof.

(In the event of any discrepancy between the above identification and the real property described herein, the real property described will control.)

This Easement Deed is granted effective of the State of California's acceptance of this deed, by MARTIN AROZ AND JOAN AROZ, husband and wife as community property with right of survivorship ("Grantor") to the Department of Water Resources of the State of California, a public agency, ("Grantee"),

For good and valuable consideration, the receipt and sufficiency of which is hereby acknowledged, and pursuant to the laws of the State of California, Grantor grants and conveys to Grantee the perpetual right-of-way and easement in the real property ("Property") situated in the County of Yolo, State of California, more specifically described in Exhibit A, attached and incorporated by this reference, for the purposes of seasonal floodplain fisheries rearing habitat and fish passage in the Yolo Bypass.

Grantee has the right for the flowage of water over and upon the Property as may be required for the present and future permitted construction and operation of fish passage and floodplain restoration projects, including the right of access by authorized representatives of the Grantee. The flowage right includes the right to flow water and materials and by said flow erode; or place or deposit earth, debris, sediment, or other material.

The covenants, terms, conditions, and restrictions of this Easement shall be binding upon, and inure to the benefit of, the parties and their respective personal representatives, heirs, successors, and assigns, and shall constitute a servitude running in perpetuity with the Property.

For discussion purposes only

EXHIBIT "A"

All that real property situated in a portion of Section 9, Township 6 North, Range 3 East, MDM, in the unincorporated area of the County of Yolo, State of California, described as follows:

YBSH-154

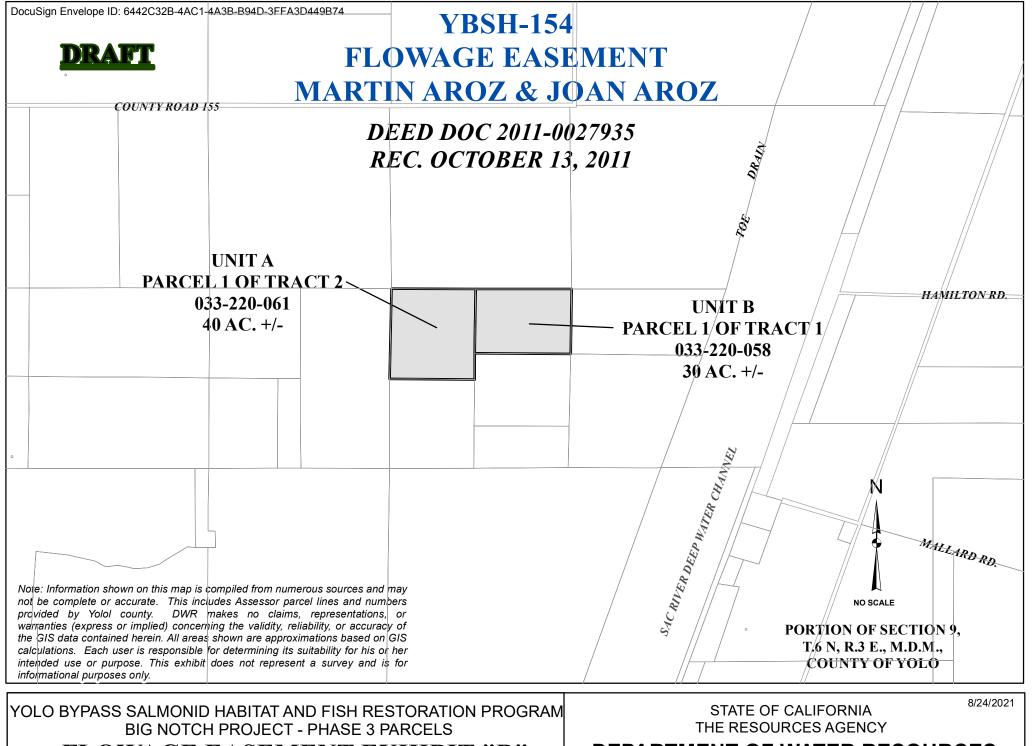
<u>UNIT A</u>

Parcel 1 of Tract 2 per DEED DOC-2011-0027935 40 ACRES, MORE OR LESS APN 033-220-061

<u>UNIT B</u>

Parcel 1 of Tract 1 per DEED DOC-2011-0027935 30 ACRES, MORE OR LESS APN 033-220-058

KRISTOPHER KLIMA, PLS



FLOWAGE EASEMENT EXHIBIT "B"

This exhibit does not represent a survey and is for informational purposes only.

DEPARTMENT OF WATER RESOURCES

DIVISION OF ENGINEERING - GEOMATICS BRANCH

Executed on				
			-	
GRANTOR	K(S)			
STATE OF CALIFORNIA }				
	SS			
County of				
On	, 20	, before me,		
acknowledged to me that he	e/she/they exec	uted the san	who proved s) is/are subscribed to the within ne in his/her/their authorized cap s), or the entity upon behalf of w	pacity(ies), and that by
I certify under PENALTY O	F PERJURY un	der the laws	of the State of California that th	e foregoing paragraph is
true and correct.			otary public or other officer comp	
WITNESS my hand and off	icial seal	cert sigr atta	ificate verifies only the identity of ned the document to which this c ched, and not the truthfulness, a nat document.	of the individual who certificate is
[SEAL]		N	OTARY PUBLIC IN AND FOR THE ST	ATE OF CALIFORNIA
(CERTIF	FICATE OF ACC	CEPTANCE,	GOVERNMENT CODE, SECTIO	N 27281)
			by and through the Department of Wate within deed and consents to the record	
IN WITNESS WHEREOF, I have h	nereunto set my han	nd this	day of	, 20
		Ī	Director of Water Resources	
		ı	Зу	-
		-	Attorney in Fact	

Yolo Bypass Big Notch Project

APN: 033-220-058 01

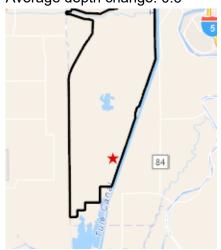
Owner: MARTIN AROZ & JOAN AROZ

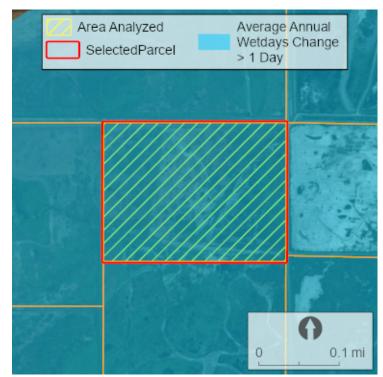
Parcel area: 30.5 acres Area within YB: 30.5 acres

Annual wetted-days

Current: 34.2 Project: 43.7 Change: 9.5

Average depth change: 0.6







Water	Last Da	ay Wet¹	Wetd	lays¹	Average Depth (ft)					
Year	Current	Project	Current	Project	Daily Change ²	Current	Project			
1997	02-22	02-24	64	71	0.4	6.2	5.9			
1998	06-14	06-14	110	116	0.1	4.9	4.8			
1999	04-05	04-20	51	78	0.4	3.3	2.6			
2000	03-24	03-26	38	41	0.1	5.5	5.3			
2001		03-14	0	5	0.7		0.7			
2002	01-17	01-19	13	17	0.8	2.1	2.4			
2003	05-09	05-11	29	59	0.9	1.4	1.6			
2004	03-19	03-21	40	50	0.7	3.9	3.6			
2005	05-30	05-30	25	35	0.7	1.2	1.3			
2006	05-11	05-18	119	132	0.3	5.1	4.8			
2007			0	0						
2008	02-07	02-11	5	13	1.0	0.3	1.1			
2009		03-11	0	4	0.7		0.7			
2010	02-04	02-15	9	23	1.1	0.5	1.3			
2011	04-17	04-19	44	55	0.6	4.0	3.6			
2012			0	0						

¹ Parcels are classified wet if 30% or more of a parcel area is wet to ignore shallow standing water

	Monthly Average				Monthly Average Percent Area (%)													
	Deptl	h (ft)	Wet	days	Di	ry	< 6	in	6-12	2 in	12-1	8 in	18-2	4 in	24-3	6 in	>36	in
	Current	Project	Current	Project	Current	Project	Current	Project	Current	Project	Current	Project	Current	Project	Current	Project	Current	Project
November			0.0	0.0	100.0	100.0	0.0	0.0	0.0	0.0	0.0	0.0	0.0	0.0	0.0	0.0	0.0	0.0
December	2.3	2.2	2.2	3.8	93.6	88.6	1.8	1.7	0.6	1.0	0.5	1.4	1.0	1.3	8.0	3.5	1.7	2.4
January	4.6	4.0	8.8	11.8	74.0	63.7	3.8	2.6	2.2	2.0	2.1	3.2	1.4	4.6	1.5	7.1	14.9	16.7
February	5.4	4.5	7.0	9.2	76.3	69.0	2.4	3.2	1.2	2.0	0.4	1.9	0.5	2.5	1.2	2.6	17.9	18.8
March	4.3	4.2	9.2	10.1	71.6	68.7	1.8	2.1	1.4	1.6	1.6	2.1	1.9	1.8	2.7	3.3	19.1	20.4
April	4.3	4.0	5.1	5.9	84.0	82.0	2.2	2.5	1.1	1.4	1.0	1.7	0.6	1.1	0.9	1.0	10.3	10.3
May	2.2	1.7	1.2	2.1	96.3	94.2	1.0	2.0	0.3	0.7	0.2	0.8	0.2	0.3	0.7	0.8	1.2	1.2
June	1.9	1.9	0.8	0.8	97.8	97.7	0.5	0.6	0.2	0.2	0.2	0.2	0.2	0.2	0.4	0.4	0.6	0.6

All information provided by the Department of Water Resources made available to provide immediate access for the convenience of interested persons. While the Department of be reliable, human or mechanical error remains a possibility. Therefore, the Department does not guarantee the accuracy, completeness, timeliness, or correct sequencing of the information. Neither the Department of Water Resources nor any of the sources of the information shall be responsible for any errors or omissions, or for the use or results obtained from the use of this information.

² Daily change is calculated for pixels and then averaged and may not be equal to project - current

Yolo Bypass Big Notch Project

APN: 033-220-061 01

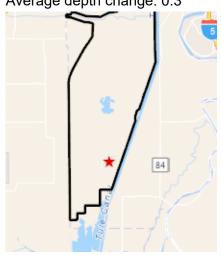
Owner: MARTIN AROZ AND JOAN AROZ

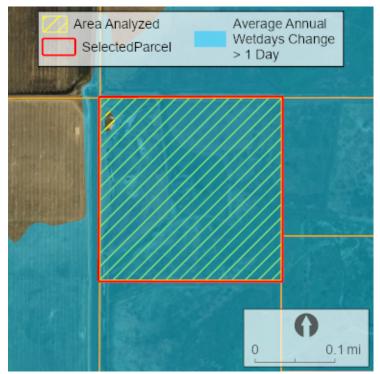
Parcel area: 40.2 acres
Area within YB: 40.2 acres

Annual wetted-days Current: 25.9

> Project: 34.6 Change: 8.8

Average depth change: 0.3





	CO CALL										
Water	Last Da	ay Wet¹	Wetd	lays¹	Average Depth (ft)						
Year	Current	Project	Current	Project	Daily Change ²	Current	Project				
1997	02-17	02-21	56	68	0.2	5.4	4.8				
1998	06-09	06-09	95	98	0.1	4.1	4.1				
1999	04-02	04-03	38	56	0.2	2.6	2.2				
2000	03-20	03-21	33	35	0.1	4.6	4.5				
2001			0	0	0.1		0.1				
2002	01-15	01-17	11	14	0.6	1.3	1.5				
2003	01-23	02-02	16	37	0.6	1.0	1.0				
2004	03-15	03-18	28	43	0.4	3.8	3.0				
2005	05-27	05-28	4	20	0.3	1.6	0.8				

119

0

9

0

11

44

0

CALIFORNIA DEPARTMENT OF WATER RESOURCES

0.2

0.3

0.1

0.9

0.3

4.2

0.6

0.1

3.9

3.9

0.3

0.1

0.9

3.0

104

0

0

0

0

29

		Monthly	Average			Monthly Average Percent Area (%)												
	Dept	h (ft)	Weto	days	Di	ry	< 6	in	6-12	2 in	12-1	8 in	18-2	4 in	24-3	6 in	>36	6 in
	Current	Project	Current	Project	Current	Project	Current	Project	Current	Project	Current	Project	Current	Project	Current	Project	Current	Project
November			0.0	0.0	100.0	100.0	0.0	0.0	0.0	0.0	0.0	0.0	0.0	0.0	0.0	0.0	0.0	0.0
December	2.3	1.6	1.3	2.9	96.5	92.4	1.0	1.5	0.5	2.1	0.3	1.7	0.1	0.6	0.3	0.4	1.3	1.3
January	4.7	3.4	6.1	10.4	81.9	70.9	1.6	4.4	1.0	4.1	0.8	3.7	0.8	2.2	1.8	2.3	12.2	12.4
February	4.8	4.1	5.7	7.5	80.4	75.6	0.6	2.7	0.6	1.7	0.7	1.3	0.9	1.2	1.6	2.1	15.2	15.4
March	3.5	3.4	7.9	8.5	76.3	74.2	2.0	2.1	1.5	1.9	1.3	1.4	1.1	1.7	3.5	4.0	14.3	14.7
April	3.9	3.8	3.8	4.1	88.1	87.4	0.8	1.3	0.4	0.6	0.5	0.5	0.6	0.6	1.5	1.5	8.0	8.1
May	1.7	1.7	0.8	0.9	97.7	97.5	0.3	0.4	0.3	0.4	0.3	0.3	0.3	0.3	0.7	0.7	0.3	0.4
June	1.4	1.5	0.4	0.4	98.7	98.7	0.3	0.3	0.2	0.2	0.2	0.2	0.3	0.2	0.3	0.4	0.1	0.1

2006

2007

2008

2009

2010

2011

2012

05-08

04-13

05-08

02-08

02-04

04-14

All information provided by the Department of Water Resources made available to provide immediate access for the convenience of interested persons. While the Department of be reliable, human or mechanical error remains a possibility. Therefore, the Department does not quarantee the accuracy, completeness, timeliness, or correct sequencing of the information. Neither the Department of Water Resources nor any of the sources of the information shall be responsible for any errors or omissions, or for the use or results obtained from the use of this information.

¹ Parcels are classified wet if 30% or more of a parcel area is wet to ignore shallow standing water

² Daily change is calculated for pixels and then averaged and may not be equal to project - current

STATE OF CALIFORNIA – CALIFORNIA NATURAL RESOURCES AGENCY

GAVIN NEWSOM, Governor

DEPARTMENT OF WATER RESOURCES

P.O. BOX 942836 SACRAMENTO, CA 94236-0001 (916) 653-5791



Formatted: Font: (Default) Arial, 12 pt

eleted: 9

Mr. Michael Barkoski, Reality Office

US Fish and Wildlife Service Sacramento Fish and Wildlife Office 2800 Cottage Way, Room W-2605 Sacramento, CA 95825

Mr. Craig Isola Sacramento NWR US Fish and Wildlife Service 752 County Road 99W Willows, CA 95988

Dear Messrs. Barkoski and Isola:

The State of California Department of Water Resources (DWR) is proposing to implement the Yolo Bypass Salmonid Habitat Restoration and Fish Passage Project (Big Notch Project), which has been developed to improve fish passage and increase floodplain fisheries rearing habitat in the Yolo Bypass and the lower Sacramento River basin. The Big Notch Project will require flowage easements to be acquired over several properties.

The Yolo County records indicate that the United States Fish and Wildlife Service (USFWS) holds a conservation easement on property identified as Yolo County Assessor's Parcel Nos. 033-220-058 and 033-220-061, also known as DWR Parcel No. YBSH-154. DWR Parcel No. YBSH-154 is owned by Mr. Martin Aroz and Mrs. Jean Aroz and is within the Big Notch Project area. DWR is proposing to acquire a flowage easement over the entirety of this property in conjunction with the Big Notch Project. A copy of DWR's easement deed including legal plat map depicting the area of DWR Parcel No. YBSH-154 and a copy of the inundation modeling impact report for this property are attached to this letter.

The Big Notch Project is needed because substantial changes have been made to the historical floodplain of California's Central Valley for water supply and flood control purposes. These activities have resulted in losses of rearing fish habitat, migration corridors, and food web production for fish, negatively affecting native fish species that rely on a floodplain habitat.

The restored habitat will support the growth of a healthy population of salmon and improve conditions for survival of the endangered Delta Smelt and Green Sturgeon native-fish species by improving migration pathways through the Sacramento River, the floodplains of the Yolo Bypass, and the Sacramento-San Joaquin Delta.

Deleted: ¶

Messrs. Barkoski and Isola Deleted: ¶ Page 2 Deleted: ¶ Deleted: 2 Formatted: Font: (Default) Arial, 12 pt As part of DWR outreach activities, DWR and USFWS previously met to introduce the Formatted: Header distance from edge: 0.5" Project to USFWS on February 19, 2021. Now that the Project is progressing into the land acquisition phase, DWR would like to discuss this specific proposed acquisition with you and any public agencies that funded, or required for permitting, the conservation easement. In addition, you may submit written comments on the acquisition, including identifying any potential conflict between the public use proposed for the property and the purposes and terms of the conservation easement, to DWR at the Post Office, Box 942836, Sacramento, CA 94236-0001, Attn: Mr. Fahmi H. Kassis, Deleted: .O. Associate Right of Way Agent, within 45 days from the date this notice. As the easement holder, the California Code of Civil Procedure Section 1240.055 requires, under certain circumstances (see Code of Civil Procedure Section 1240.055 (c)(2)[(A) and (B)]), that you do the following within 15 days of receipt of this notice: (1) Forward a copy of this notice by first-class mail to each public entity that provided funds for the purchase of the easement or that imposed conditions on approval or permitting of a project that were satisfied, in whole or in part, by the creation of the conservation easement; and (2) Inform each public entity that it may also submit written comments, including identifying any potential conflict between the public use proposed for the property and the purposes and terms of the conservation easement, within 45 days from the date of this notice, and that any comments should be submitted to DWR at the address provided above; and (3) If forwarding this notice to another public entity (as stated above), please notify DWR of the entity name and contact information. Thank you for your cooperation. Jf you have any comments or questions regarding the Deleted: Big Notch Project or proposed acquisition, or if providing public entity contact information, you may contact me directly via telephone at (916) 902-7021, toll free at 1-800-600-4397, by e-mail at Fahmi. Kassis@water.ca.gov, or at the address provided above. Sincerely. Formatted: Font: Monotype Corsiva Fahmi H. Kassis Deleted: ¶ Associate Right of Way Agent **Enclosures:** Conservation Easement Deed with legal plat Inundation modeling information

Status: Completed

IP Address: 136,200,53,21

Sent: 7/14/2022 2:12:02 PM

Certificate Of Completion

Envelope Id: 6442C32B4AC14A3BB94D3FFA3D449B74

Subject: Please DocuSign: 073FK071422CP.docx, CE_2003-0030566.pdf, Aroz (YBSH-154) Easement Deed.pdf, Ar...

FormID:

Source Envelope:

Document Pages: 22 Signatures: 1 **Envelope Originator:** Certificate Pages: 2 Initials: 0 Carlyn Pipkins

715 P Street AutoNav: Enabled

Envelopeld Stamping: Enabled Sacramento, CA 95814 Time Zone: (UTC-08:00) Pacific Time (US & Canada) Carlyn.Pipkins@water.ca.gov

Record Tracking

Status: Original Holder: Carlyn Pipkins Location: DocuSign

7/14/2022 1:20:29 PM Carlyn.Pipkins@water.ca.gov

Pool: StateLocal Security Appliance Status: Connected

Storage Appliance Status: Connected Pool: Department of Water Resources Location: DocuSign

Signer Events Signature **Timestamp**

Fahmi Kassis Sent: 7/14/2022 1:24:30 PM Faluni kassis Fahmi.Kassis@water.ca.gov Viewed: 7/14/2022 1:47:02 PM

Department of Water Resources Signed: 7/14/2022 1:47:26 PM Security Level: Email, Account Authentication

Signature Adoption: Pre-selected Style (None) Using IP Address: 136.200.53.23

Electronic Record and Signature Disclosure:

Not Offered via DocuSign

In Person Signer Events Signature **Timestamp**

Editor Delivery Events Status Timestamp

Agent Delivery Events Status Timestamp

Intermediary Delivery Events Status Timestamp

Timestamp Certified Delivery Events Status

Alejandra Lopez Sent: 7/14/2022 1:47:28 PM

VIEWED Viewed: 7/14/2022 2:12:02 PM Alejandra.Lopez@water.ca.gov Department of Water Resources

Security Level: Email, Account Authentication Using IP Address: 107.220.111.169

Electronic Record and Signature Disclosure:

Not Offered via DocuSign

(None)

Carbon Copy Events Status Timestamp

Linus A. Paulus COPIED

Linus.Paulus@water.ca.gov

Manager, Acquisition and Appraisal Section Department of Water Resources

Security Level: Email, Account Authentication

Electronic Record and Signature Disclosure:

(None)

Not Offered via DocuSign

Witness Events	Signature	Timestamp
Notary Events	Signature	Timestamp
Envelope Summary Events	Status	Timestamps
Envelope Sent	Hashed/Encrypted	7/14/2022 1:24:30 PM
Certified Delivered	Security Checked	7/14/2022 2:12:02 PM
Signing Complete	Security Checked	7/14/2022 1:47:26 PM
Completed	Security Checked	7/14/2022 2:12:02 PM
Payment Events	Status	Timestamps