#### CALIFORNIA WATER COMMISSION

715 P STREET, P.O. BOX 942836 SACRAMENTO, CA 94236-0001 (916) 902-7328



March 24, 2022

Chair

Matthew Swanson Vice-Chair

Samantha Arthur Mr. Michael Borkoski, Realty Office

Member US Fish and Wildlife Service

Daniel Curtin Member Sacramento Fish and Wildlife Office 2800 Cottage Way, Room W-2605

Kimberly Gallagher Member

**Alexandre** 

Makler

Mr. Craig Isola Sacramento NWR

Member United States Fish and Wildlife Service

Sacramento, CA 95825

Jose Solorio Member 752 County Road 99W Willows, CA 95988

Fern Steiner Member

Subject: DWR Parcel No. YBSH-136, APN 042-270-013

DWR Parcel No. YBSH-138, APNs 042-270-014, and 042-260-023

DWR Parcel No. YBSH-139, APN 042-270-017 DWR Parcel No. YBSH-162, APN 042-270-015

DWR Parcel No. YBSH-163, APNs 042-240-005, and 042-260-020

California Water Commission – Informational Hearing

Dear Messrs. Borkoski and Isola:

This letter serves as notice that the Department of Water Resources (DWR) has sent a notice to the California Water Commission (Commission) that DWR intends to request a Resolution of Necessity at a future meeting. Pursuant to the Commission's Procedures for Resolutions of Necessity and Eminent Domain, the Commission will hold an informational briefing at its April 20, 2022 Commission Meeting. No action will be taken by the Commission at this meeting on this matter.

You are being notified as the holder of the conservation easement on these properties, pursuant to the California Code of Civil Procedure (CCP) Sections 1245.235 and 1240.055. You and/or your representative are invited to attend the Commission meeting and comment to the Commission on this matter. Comments will be limited to three (3) minutes, consistent with the Commission's standard practices. The Commission will also consider any written comments you may wish to submit prior to the meeting, pursuant to this Notice. Please submit any written comments at least 3 three business days prior to the Meeting, to allow sufficient time to circulate to the Commissioners for their review.



Please send any written comments to:

Holly Geneva Stout, Esq. California Water Commission P.O. Box 942836 Sacramento, CA 94236-0001 Email: cwc@water.ca.gov

The CCP provides procedures for public agencies to acquire private property for public use. It requires that every agency, which intends to condemn property, notify the owners of its intention to condemn.

Section 1240.030 of the CCP provides that the power of eminent domain may be exercised to acquire property for a proposed project if the following conditions are established:

- 1. The public interest and necessity require the proposed project; and
- 2. The proposed project is planned and located in a manner that will be most compatible with the greatest public good and the least private injury; and
- This property is necessary for the project.

Section 1245.230 of the CCP further requires that the offer required by Government Code Section 7267.2 has been made to the owner of record. Written offers were sent to the addresses for each these properties that appear on the County's records on January 24, 2022. DWR will be presenting on the above listed conditions.

Additionally, pursuant to CCP § 1240.055, notices were sent to the address listed above as the holder of a conservation easement on the properties on January 24, 2022.

The Commission Meeting is scheduled to take place as follows:

#### California Water Commission - April 20, 2022 Commission Meeting

Date: Wednesday, April 20, 2022

Time: 9:30 am

Location: State of California, Resources Building, 715 P St, First Floor Auditorium,

Sacramento, CA 95814

Online: link below

https://us02web.zoom.us/j/88564542493?pwd=cHcrM1VRWmxieXk2bnNVZU1UOVZFZz09

The meeting agenda will be published ten (10) days in advance of the meeting on the Commission's website, www.cwc.ca.gov, and will contain the necessary information related to participation.

A description of the required property that is the subject of this informational briefing is attached to this Notice. Also attached is a copy of the Commission's Procedures for Resolutions of Necessity and Eminent Domain, as of February 20, 2013.

DWR proposes to acquire 1,287.30± acres of easements over all of the following Yolo County Assessor's Parcel Nos. (APN) through the exercise of the power of eminent domain for the Yolo Bypass Salmonid Habitat Restoration and Fish Passage Project:

APN 042-270-013 (DWR Parcel No. YBSH-136), 338.21± acres APNs 042-270-014 and 042-260-023 (DWR Parcel No. YBSH-138), 323± acres

APN 042-270-017 (DWR Parcel No. YBSH-139), 142.09± acres

APN 042-270-015 (DWR Parcel No. YBSH-162), 314± acres

APNs 042-240-005 and 042-260-020 (DWR Parcel No. YBSH-163), 170± acres

If DWR determines it is necessary to proceed with requesting Resolutions of Necessity, a separate notice will be sent to the addresses listed above at least 21 days prior to the hearing.

If you have any questions regarding this eminent domain proceeding, please contact Linus A. Paulus, Manager, Acquisition and Appraisal Section, Division of Engineering, DWR, at (916) 902-7384, or linus.paulus@water.ca.gov. If you have questions regarding the Commission meeting or its logistics, please contact Holly Stout, Attorney, California Water Commission, at (916) 902-7098, or holly.stout@water.ca.gov.

Sincerely,

Joe Yun

Executive Officer, California Water Commission

Attachments: Property Descriptions

Jarefol Ry

CWC Procedures for Resolutions of Necessity and Eminent Domain

All that real property situated in portions of Sections 35 and 36, Township 9 North, Range 3 East, MDM, in the unincorporated area of the County of Yolo, State of California, described as follows:

#### **YBSH-138**

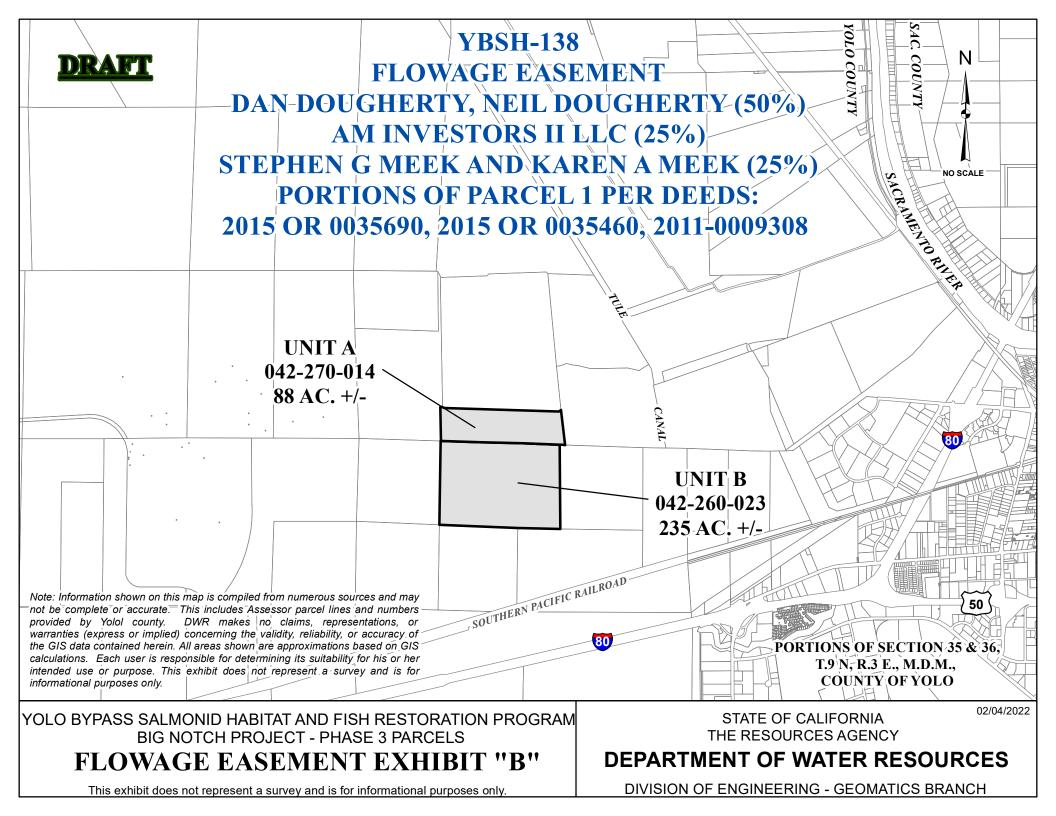
## <u>UNIT A</u>

Portion of Parcel 1 per DEED 2015 O.R. 0035690, DEED 2015 O.R. 0035460, and DEED 2011-0009308 88 ACRES, MORE OR LESS APN 042-270-014

## **UNIT B**

Portion of Parcel 1 per DEED 2015 O.R. 0035690, DEED 2015 O.R. 0035460, and DEED 2011-0009308 235 ACRES, MORE OR LESS APN 042-260-023

As shown on EXHIBIT "B" attached hereto.



All that real property situated in portions of Sections 34 and 35, Township 9 North, Range 3 East, MDM, in the unincorporated area of the County of Yolo, State of California, described as follows:

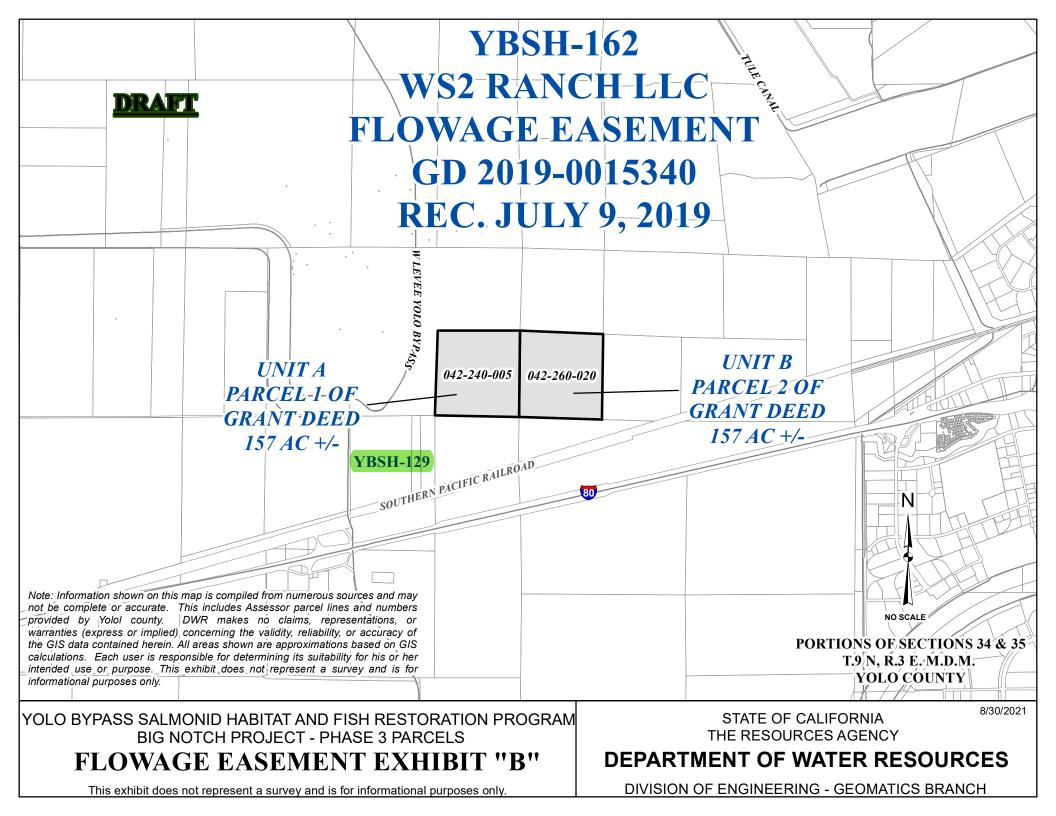
## **YBSH-162**

# <u>UNIT A</u>

PARCEL ONE OF DEED 2019 O.R. 0015340 157 ACRES, MORE OR LESS APN 042-240-005

# <u>UNIT B</u>

PARCEL TWO OF DEED 2019 O.R. 0015340 157 ACRES, MORE OR LESS APN 042-260-020



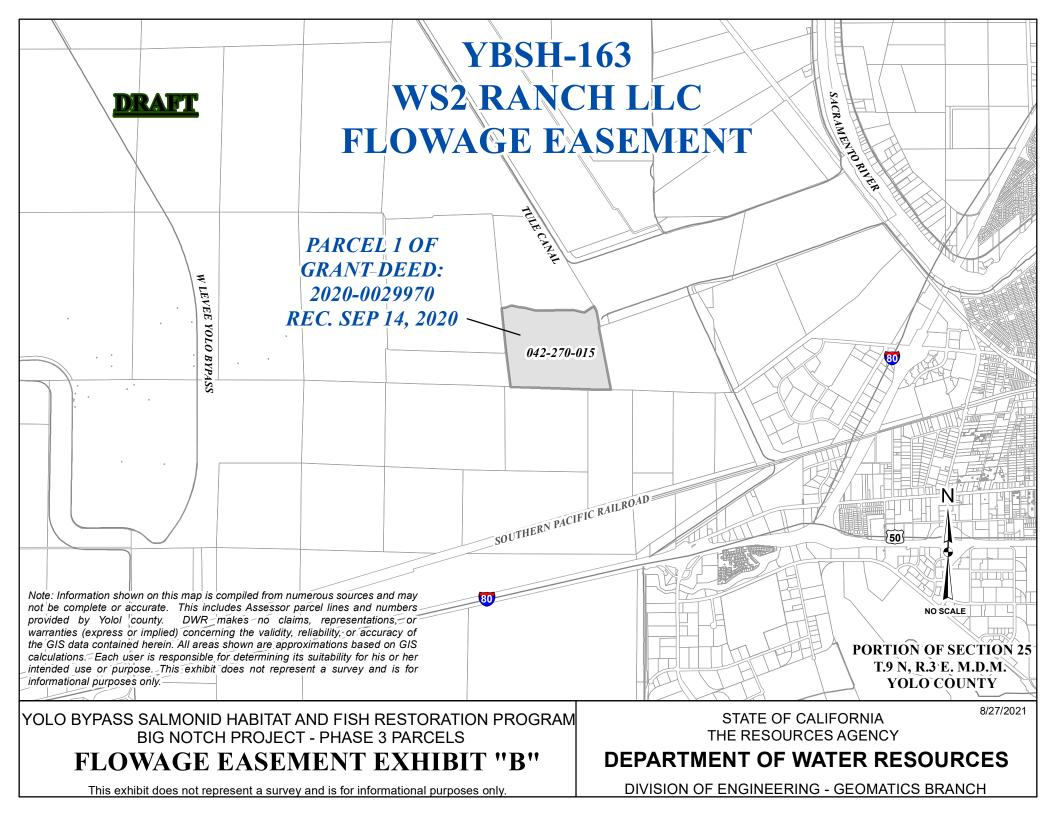
V	D	C	ш	-1	C	2
Y	ы	.5	н	-1	n	-5

All that real property situated in a portion of Section 25, Township 9 North, Range 3 East, MDM, in the unincorporated area of the County of Yolo, State of California, described as follows:

All of that parcel of land described as Parcel 1 in that Grant Deed Doc. 2020-0029970, recorded Sep 20, 2020, Official Records of Said County.

Containing 170 acres, more or less.

See EXHIBIT "B" attached hereto and made a part hereof.



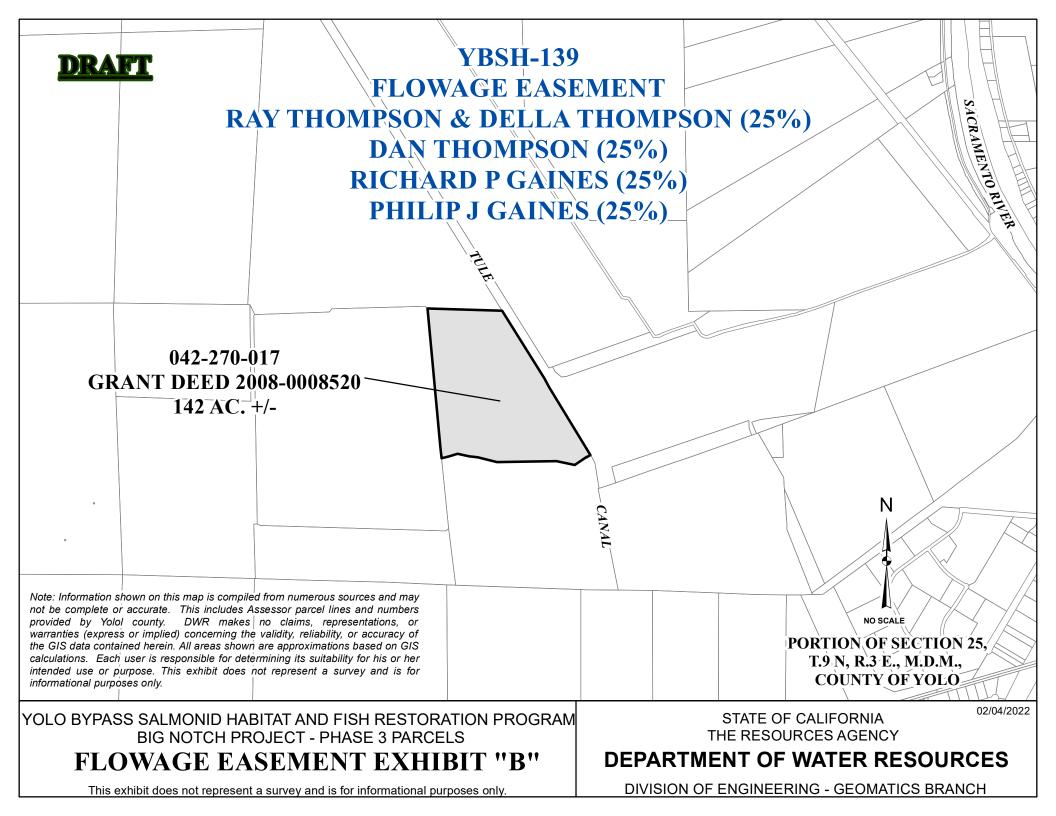
V	BS	ш	4	2	a
Y	B.5	н	-1	.5	м

All that real property situated in a portion of Section 25, Township 9 North, Range 3 East, MDM, in the unincorporated area of the County of Yolo, State of California, described as follows:

All of that parcel of land as described in that Grant Deed 2008-0008520, recorded March 21, 2008, Official Records of Said County.

As shown on EXHIBIT "B" attached hereto.

Containing 142.09 acres, more or less.



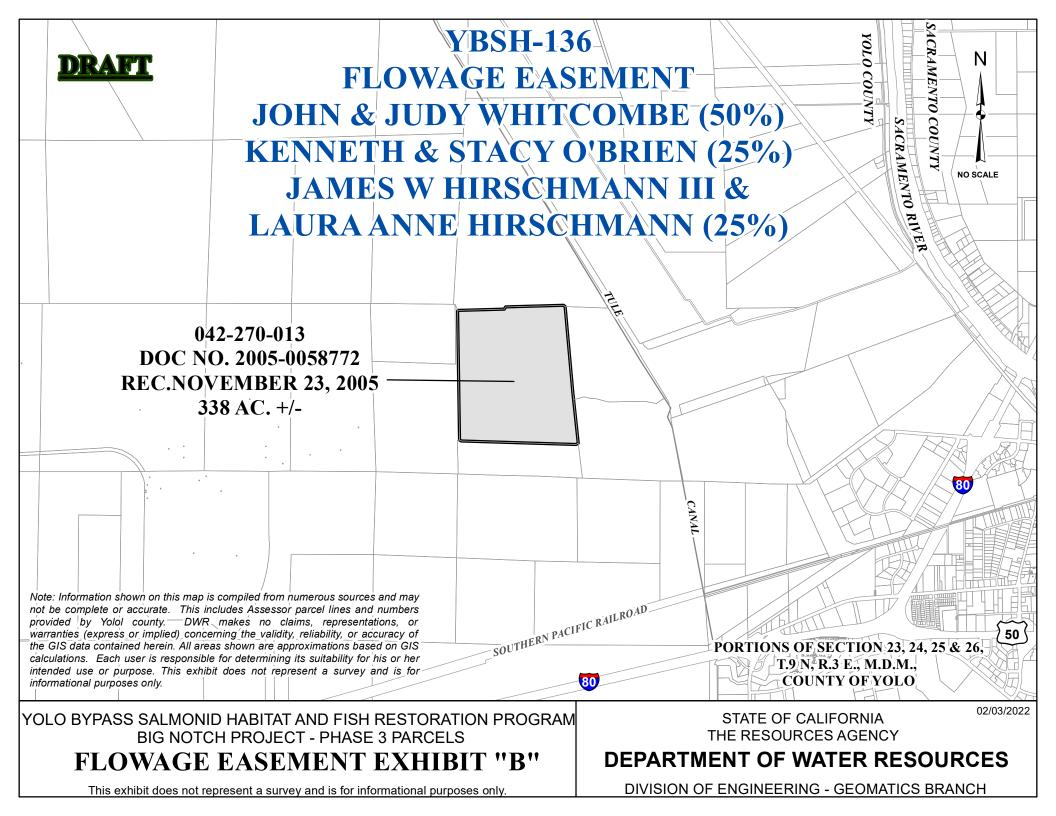
<b>\/</b>	BS		4	2	^
T	$\sigma$	п	- 1	-2	n

All that real property situated in portions of Sections 23, 24, 25 and 26, Township 9 North, Range 3 East, MDM, in the unincorporated area of the County of Yolo, State of California, described as follows:

All of that parcel of land as described in that Grant Deed 2005-0058772, recorded November 23, 2005, Official Records of Said County.

As shown on EXHIBIT "B" attached hereto.

Containing 338.21 acres, more or less.



Adopted: August 17, 2011 Revised: February 20, 2013

Page 1



#### **Procedures for Resolutions of Necessity and Eminent Domain**

#### Overview

The Department of Water Resources (DWR) may acquire property for constructing, maintaining, or operating State Water Project facilities but it may not commence an eminent domain proceeding until its governing body has adopted a resolution of necessity. The governing body is the California Water Commission. Code of Civil Procedure Section 1245.210.

California Water Code Section 11575 gives DWR the authority to acquire land for the purpose of constructing, maintaining or operating the State Water Project.

CWC §11575. For the purpose of constructing, maintaining, and operating the project and for the purpose of providing and substituting new facilities for facilities to be taken or destroyed, the department may acquire for and in the name of the state, by gift, exchange, purchase, or eminent domain proceedings, within or without the state, any and all water, water rights, rights-of-way, easements, land, electric power, power resources and facilities, and property or appurtenances thereto of every kind and description and any appurtenances to any such property as the department determines to be required and necessary for the proper construction, maintenance, and operation of the project and for effectuating the purposes and objects to be accomplished by the construction, maintenance, and operation of the project, and for providing and substituting new facilities for facilities taken or destroyed.

Water Code Section 11580 gives DWR the ability to exercise the power of eminent domain if DWR cannot acquire the necessary property through an agreement with the owner and if the project for which the property is being acquired has been authorized and funds are available.

CWC §11580. When the department cannot acquire any necessary property by agreement with the owner, the department may exercise the power of eminent domain to acquire the property in the name of the state if the project for which the property is being acquired has been authorized and funds are available therefore.

Before DWR may commence any eminent domain proceeding, it must obtain a resolution of necessity from the California Water Commission:

CCP 1245.220. A public entity may not commence an eminent domain proceeding until its governing body has adopted a resolution of necessity that meets the requirements of this article.

CCP 1245.210. As used in this article, "governing body" means: (h) In the case of a taking by the Department of Water Resources, the California Water Commission.

Adopted : August 17,2011 Revised: February 20, 2013

Page 2

### **Procedures for Consideration of Resolution of Necessity**

This document describes the California Water Commission's procedures for considering a resolution of necessity. It is the intent of the Commission to provide a transparent and well-defined process in order to ensure all legal requirements have been met, and affected and interested parties are provided due process.

#### 1. Notification of Commission Consideration of a Resolution of Necessity

DWR shall inform the Commission it intends to request a resolution of necessity. The Commission will notice the item on its meeting agenda and send a notice to the landowner of the property for which the resolution of necessity is being considered at least 21 days prior to the meeting. The notification to the landowner will include the date, time, and location of the Commission meeting, information about the proposed resolution of necessity, a copy of the Commission's procedures, and an explanation of opportunities to provide written and oral public comments.

In addition, DWR will notify the Commission if additional interests in any of the properties for which it intends to seek a resolution of necessity have already been appropriated for another public use. The Commission will inform these additional interest holders of the Commission's intent to consider a resolution of necessity at least 21 days prior to the meeting.

#### 2. Consideration of Evidence in support of Resolution of Necessity

At a public meeting, the Commission will consider evidence in support of the specific findings required for a resolution of necessity pursuant to Section 1245.230, which states:

In addition to other requirements imposed by law, the resolution of necessity shall contain all of the following:

- (a) A general statement of the public use for which the property is to be taken and a reference to the statute that authorizes the public entity to acquire the property by eminent domain.
- (b) A description of the general location and extent of the property to be taken, with sufficient detail for reasonable identification.
- (c) A declaration that the governing body of the public entity has found and determined each of the following:
  - (1) The public interest and necessity require the proposed project.
  - (2) The proposed project is planned or located in the manner that will be most compatible with the greatest public good and the least private injury.

Adopted : August 17,2011 Revised: February 20, 2013

Page 3

(3) The property described in the resolution is necessary for the proposed project.

(4) That either the offer required by Section 7267.2 of the Government Code has been made to the owner or owners of record, or the offer has not been made because the owner cannot be located with reasonable diligence.

In addition, in the event a property (or recorded interest in a property) that is the subject of a resolution of necessity has already been appropriated for public use, the Commission must follow the procedures outlined in this document to make determinations that the new use is either compatible with or more necessary than the existing use as required under CCP 1240.510 and 1240.610:

CCP 1240.510. Any person authorized to acquire property for a particular use by eminent domain may exercise the power of eminent domain to acquire for that use property appropriated to public use if the proposed use will not unreasonably interfere with or impair the continuance of the public use as it then exists or may reasonably be expected to exist in the future. Where property is sought and the resolution of necessity if one is required, shall refer specifically to this section.

CCP 1240.610 Any person authorized to acquire property for a particular use by eminent domain may exercise the power appropriated to public use if the use for which the property is sought to be taken is a more necessary public use than the use to which the property is appropriated. Where property is sought to be acquired pursuant to this section, the complaint, and the resolution of necessity if one is required, shall refer specifically to this section.

DWR will prepare and provide a Staff Report to the Commission for the agenda that includes the information necessary in order to ensure that all applicable requirements for a resolution of necessity have been met (CCP 1245.230 and 1240.510 and 1240.610). The report shall include the following:

- A description of the project.
- An explanation of why the project is necessary and in the public interest.
- An explanation of the legal authority for the project and the availability of funds for the project.
- A description of any findings required under CCP 1240.510 and 1240.610.
- The status of other parcels required for the project: Total parcels; number of parcels acquired; number or parcels under right of entry; number of other owners expected to request appearance before the Commission.
- Detailed Parcel Description.

Adopted : August 17,2011 Revised: February 20, 2013

Page 4

- Maps (index map, project title sheet, appropriate plan sheets and parcel maps)
  covering the project and its relationship to the full parcel must be provided.
- A listing of the owner's primary concerns (compensation, design features, timing of the acquisition, lack of replacement housing, etc.).
- A description of any design or right of way modifications suggested by the owner, including DWR's opinion on the feasibility of these suggestions and the basis for DWR's opinion (why they are or are not feasible).
- A description of alternatives to the proposed taking that have been considered by DWR.
- A description of official contacts or attempted contacts with the property owner (or representative) involving acquisition and formal offers, as well as a summary of each of the owner's concerns.
- Identification of the appropriate contact persons within DWR that can provide additional detailed information.
- Copy of Notice to Landowner
- Copy of CEQA Compliance
- Copy of correspondence between the Department of Water Resources and the landowner only if provided by the landowner to the Commission

All affected landowners and any other members of the public may appear and speak to the Commission. Written comments may also be submitted to the Commission prior to the meeting or at the meeting.

The Commission will consider all information and comment provided. The Commission will not take action on the proposed resolution of necessity at this meeting, but will schedule potential action for a subsequent meeting as described in No. 5 below. The Commission may also request additional evidence or information from DWR for consideration.

#### 3. Consideration of Authority

As part of its deliberations, the Commission shall consider the authority of DWR to exercise eminent domain for the project, as specified in California Water Code Section 11580. If the Commission determines that DWR has not provided sufficient information to make a finding of the facts, it may request further evidence or legal analysis.

#### 4. Site Visit

Commission staff may contact the landowner to request a site visit for one or more members of the Commission to view the property in question. This visit will only take place if agreed to by the landowner. However, a site visit is not required prior to Commission consideration of the matter or prior to action on the resolution of necessity.

#### 5. Consideration of Action on Resolution of Necessity

The Commission will schedule action on the proposed resolution of necessity for a subsequent Commission meeting and will notify the affected landowner at least 21 calendar days prior to

Adopted : August 17,2011 Revised: February 20, 2013

Page 5

the meeting. Code of Civil Procedure §1245.235. In addition, the Commission will inform any holder of a recorded interest in the property that has been appropriated for public use, as identified in part one of this document, of the Commission's intent to consider a resolution of necessity at least 21 days prior to the meeting. The Commission will consider additional information, if any, and determine if there is enough evidence to satisfy CCP 1245.230 and 1240.510 and 1240.610.

At this Commission meeting, DWR staff will provide responses to questions and review the Staff Report. Staff will provide the following additional materials in the agenda packet:

- o Copy of Proposed Resolution
- o Deed
- o Proposed Commission Notice of Determination
- o Relevant CEQA Document

The Commission will accept public testimony from the landowner and any other member of the public who appears at the hearing.

The Commission may choose to take action at this meeting. To adopt a resolution of necessity requires a two-thirds vote of all members, which is a minimum of six votes in favor of the resolution of necessity regardless of the number of Commission members present at the meeting.