YOLO BYPASS SALMONID HABITAT RESTORATION & FISH PASSAGE (BIG NOTCH) PROJECT **CONSIDERATION OF RESOLUTIONS OF NECESSITY**

May 18, 2022





Liz Vasquez, PM Rachel Taylor, Attorney

Public Use (CCP § 1245.230(a)) A general statement of the public use for which the property is to be taken.

The Project will enhance floodplain rearing habitat and fish passage in the Yolo Bypass and is required for the long-term coordinated operations of the State Water Project and **Central Valley Project.**



Project Description (CCP § 1245.230(a))

- Fremont Weir
 - Originally constructed 1924
 - 1.8-mile-long concrete passive weir and apron
 - State Plan of Flood Control facility
 - Diverts flood water into the Yolo Bypass
 - Disconnects the Sacramento River and the floodplain during fish migration periods
- Proposed BNP includes excavated channels and a gated headworks that reintroduce the connection for fisheries purposes.





Project Location





WATER RESOURCES

ADULT FISH PASSAGE STRUCTURE (17-18)

FREMONT WEIR WILDLIFE AREA

FREMONT WEIR

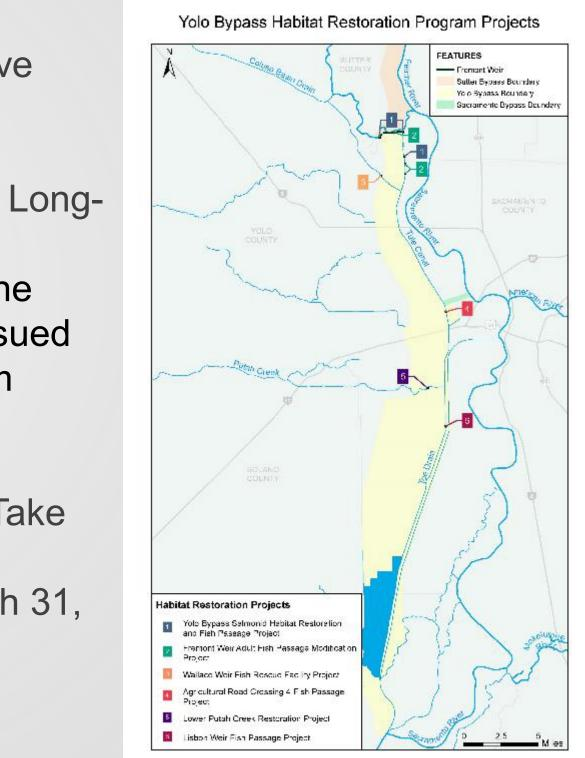


Project Necessity (CCP § 1245.230(c)(1)) The public interest and necessity require the proposed project.

The Big Notch Project was designed by the Department of Water Resources and the United States Bureau of Reclamation to achieve compliance with Reasonable and Prudent action I.6.1 and partial compliance with RPA action I.7 of the National Marine Fisheries Service's 2009 Biological Opinion and Conference Opinion on the Longterm Operations of the Central Valley Project and the State Water Project. RPA actions I.6.1 and I.7 were subsequently included in the baseline conditions for the superseding NMFS's 2019 LTO BO, issued on October 21, 2019, and is necessary for the continued long-term operations of the State Water Project;

The Project is also required under Section 9.2.2 of the Incidental Take Permit for Long-Term Operation of the State Water Project in the Sacramento-San Joaquin Delta (2081-2019-066-00), issued March 31, 2020, by the California Department of Fish and Wildlife.





Project Design (CCP § 1245.230(c)(2)) The proposed project is planned or located in the manner that will be most compatible

The proposed project is planned or located in the manner with the greatest public good and the least private injury.

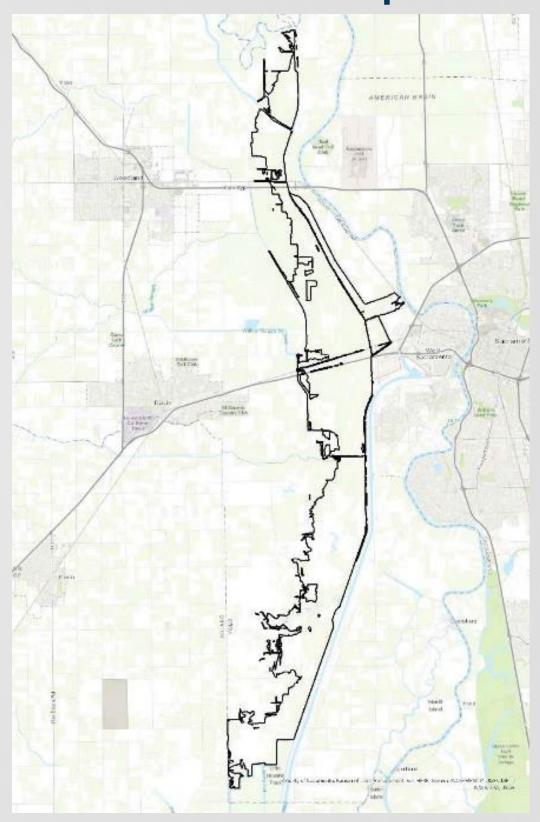
Alternative 1 - East Side Gated Notch Operation Period: November 1 – March 15

FR RESOURCES

Three of the six alternatives studied, incl. Alternative 1, were developed through coordination with various partners, including but not limited to:

U.S. Bureau of Reclamation U.S. Fish and Wildlife Service NOAA - Fisheries NMFS Army Corps of Engineers California Department of Fish & Wildlife Yolo County Landowners Non-Governmental Organizations





Environmental Compliance

- July 19, 2019 Department certified the Project Environmental • Impact Statement/Environmental Impact Report and filed a Notice of Determination (SCH# 2013032004) in compliance with the California Environmental Quality Act.
- September 19, 2019 Reclamation issued the Record of Decision in compliance with the National Environmental Policy Act.
- March 11, 2022 Department filed the Notice of Exemption with the County of Yolo, in compliance with Public Resources Code § 21080.28, which provides a CEQA exemption to allow acquisition of properties for restoration purposes.



DWR Eminent Domain Authority Reference to the statute that authorizes the public entity to acquire the property by

eminent domain. CCP § 1245.230(a).

DWR is seeking flowage easements for the purpose of fish passage as required mitigation for the long-term operations of the State Water Project.

DWR has authority under Water Code §§ 250, 253, 258, 11575 and 11580 to acquire property rights required and necessary for the operation of the State Water Project. California Code of Civil Procedure § 1240.510 allows for condemnation of property already dedicated to a public use, for a compatible public use. California Code of Civil Procedure § 1240.220 allows for taking for future use within a period of time as is reasonable.

California Code of Civil Procedure §§ 1245.210 and 1245.220 requires DWR to obtain a Resolution of Necessity from the Commission, as the appropriate governing body.



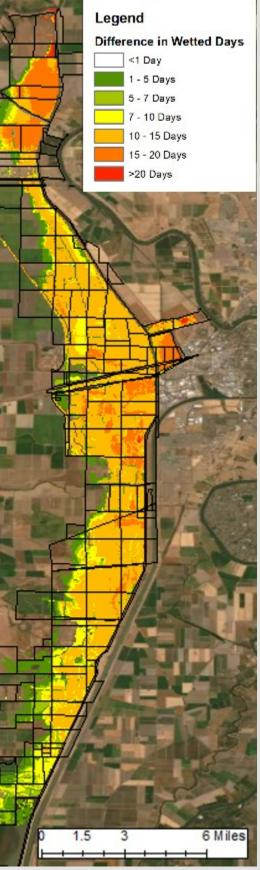


Properties Impacted (CCP § 1245.230(c)(3)) The property described in the resolution is necessary for the proposed project.

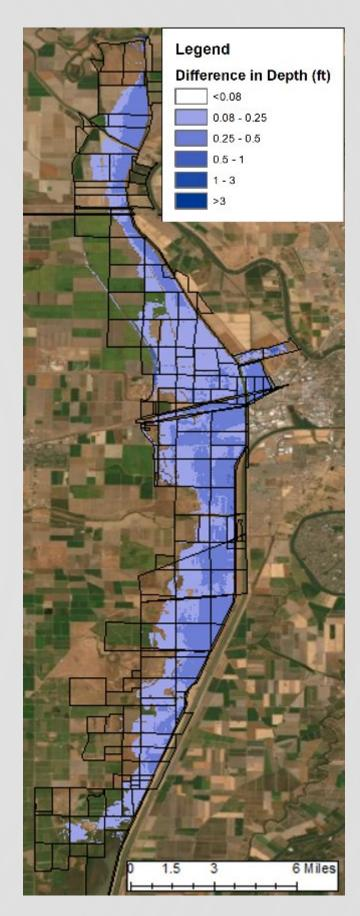
- Impacts modeled using TUFLOW (inundation model):
 - In 16 water years from 1997 to 2012
 - Figures averaged over those years
 - Analysis based on difference in wetted days and depth of water







Average Difference in Wetted Days

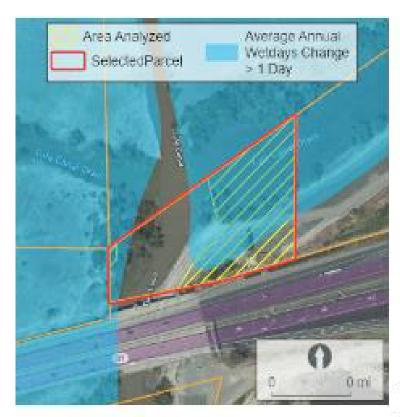


Average Difference in Depth (ft)

Example

Yolo Bypass Big Notch Project

APN: 008-010-013 Owner: PATRICK REALTY CORP. Parcel area: 3.0 acres Area within YB: 1.8 acres Annual wetted-days Current: 158.2 Project: 162.2 Change: 4.1 Average depth change: 0.6



	Monthly Average				Monthly Average Percent Area (%)													
	Depth (ft)		Wetdays		Dry		< 6 in		6-12 in		12-18 іп		18-24 in		24-36 in		>36 in	
	Current	Project	Current	Project	Current	Project	Current	Project	Current	Project	Current	Project	Current	Project	Current	Project	Current	Project
November	1.2	1.2	4.9	4.9	92.4	92.2	2.5	2.2	1.0	8.0	0.5	1.2	2.2	2.2	1.6	0.9	0.0	0.4
December	2.6	3.3	16.2	16.8	73.5	71.6	2.7	1.9	3.0	2.2	2.9	2.1	3.5	3.5	5.4	5.1	8.9	13.6
January	4.5	4.9	22.8	23.2	59.0	57.5	3.2	2.4	4.2	3.3	3.8	1.5	2.2	2.4	2.5	4.4	25.0	28.4
February	4.1	4.5	25.4	26.3	50.9	48.0	2.8	3.0	5.0	3.5	4.7	4.0	2.5	2.2	7.4	5.9	26.7	33.5
March	3.8	4.1	30.1	30.4	48.1	46.5	5.6	3.5	6.6	5.4	4.3	4.8	3.9	3.7	5.6	5.6	25.8	30.6
April	3.1	3.3	25.4	26.0	56.4	54.9	8.5	8.3	4.3	3.8	4.3	3.4	4.4	3.1	5.1	5.5	17.2	20.9
May	2.2	2.6	17.2	15.2	72.5	70.2	6.0	6.0	3.5	3.5	2.3	1.3	2.7	2.1	4.0	3.8	9.1	13.1
June	1.7	1.7	16.1	16.3	74.2	73.8	6.5	6.6	4.9	5.0	4.5	4.2	2.5	2.6	3.2	3.3	4.2	4.4

All information provided by the Department of Water Resources made available to provide immediate access for the sources of a tension to be leaves the information to be responsible for any errors or emissions, or for the use or leaves for the use of the information. No line information to of the information access for the sources of the information access to access the sources of the information access for the sources of the information access fo



WATER RESOURCES



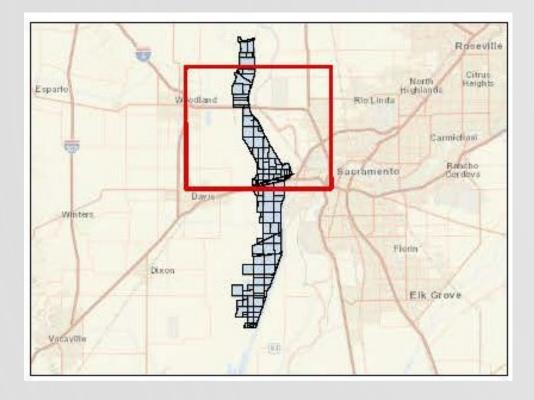
CALIFORNIA DEPARTMENT OF WATER RESOURCES

Water	Last Da	ay Wet1	Weto	lays ¹	Average Depth (ft)				
Year	Current	Project	Current	Project	Daily Change ²	Current	Project		
1997	06-30	06-30	178	180	0.3	4.7	4.8		
1998	06-30	06-30	211	212	0.3	5.3	5,5		
1999	06-26	06-28	179	188	1.2	3.4	4.2		
2000	06-30	06-30	153	153	0.6	3.8	4.2		
2001	06-29	06-30	133	136	0.4	1.5	1.8		
2002	06-30	06-30	184	168	0,5	1,9	2.2		
2003	06-30	06-30	189	190	0.8	3.0	3.8		
2004	06-30	06-30	178	178	0.6	3.4	3.8		
2005	06-30	06-30	242	242	0.2	3.0	3.2		
2006	06-30	06-30	198	200	0.3	5.5	5.7		
2007	04-21	05-08	139	147	0.6	8.0	1.2		
2008	05-01	05-01	110	111	0.4	2.3	2.6		
2009	04-17	06-07	63	71	1.0	1.6	2.4		
2010	06-01	06-02	127	129	0.6	2.7	3.1		
2011	06-30	06-30	204	205	0.7	3.4	3,9		
2012	05-18	05-18	83	86	8.0	1.0	1.5		

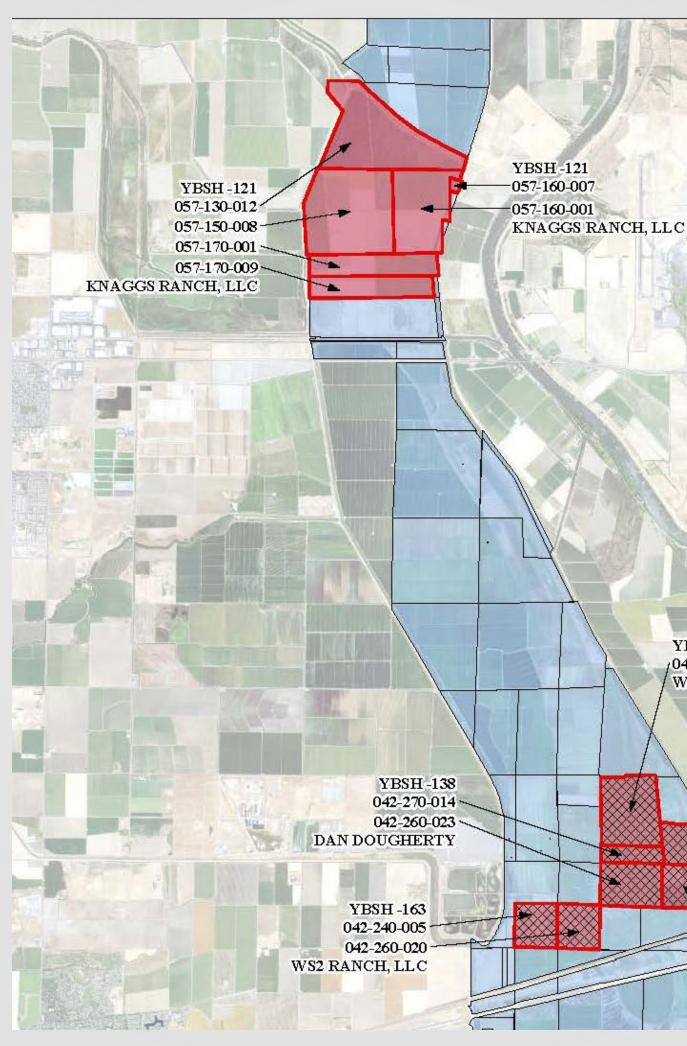
* Parcels are classified yet if 30% or more of a parcel area is wet to ignore shallow standing water i

¹² Daily change is calculated for pixels and then averaged and may not be equal to project - current.

Properties in Relation to the Project







YBSH -136 /042-270-013 WHITCOMBE, JOHN

> YBSH -162 -042-270-015 WS2 RANCH, LLC

YBSH -140 042-260-003 LYNCH FAMILY TRUST, ET AL

Resolution of Necessity Findings The governing body of the public entity has found and determined each of the following

findings. CCP § 1245.230.

- The public interest and necessity require the proposed project. 1. The proposed project is planned or located in the manner that will be 2. most compatible with the greatest public good and the least private injury.
- 3. The property described in the resolution is necessary for the proposed project.
- 4. That either the offer required by Section 7267.2 of the Government Code has been made to the owner or owners of record, or the offer has not been made because the owner cannot be located with reasonable diligence.



8A. Dan and Neil Dougherty, et al.

Owner of Record: Dan Dougherty and Neil Dougherty; AM Investors II, LLC; and Stephen G. Meek and Karen A. Meek, Trustees of the 1986 Stephen G. Meek Trust **APN(s):** 042-260-023 and 042-270-014 **DWR Parcel Number:** YBSH-138 **Approximate Acres:** 323.54±

First Written Offer (Govt. Code § 7267.2): January 24, 2022 Notice of Informational Hearing (CWC Procedures): March 24, 2022 Notice of RON Hearing (CCP § 1245.235): April 25, 2022

Conservation Easement Holder: United States Fish and Wildlife Service Notice of Intent to Acquire (CCP § 1240.055(c)): January 24, 2022 Notice of RON Hearing (CCP § 1240.055(c)): April 25, 2022





8B. John and Judy Whitcombe, et al.

Owner of Record: John Whitcombe and Judy Whitcombe; Kenneth O'Brien and Stacy O'Brien; and James W. Hirschmann II and Laura Ann Hirschmann APN(s): 042-270-013 DWR Parcel Number: YBSH-136 Approximate Acres: 338.21±

First Written Offer (Govt. Code § 7267.2): January 24, 2022 Notice of Informational Hearing (CWC Procedures): March 24, 2022 Notice of RON Hearing (CCP § 1245.235): April 25, 2022

Conservation Easement Holder: United States Fish and Wildlife Service Notice of Intent to Acquire (CCP § 1240.055(c)): January 24, 2022 Notice of RON Hearing (CCP § 1240.055(c)): April 25, 2022



8C. WS2 Ranch, LLC

Owner of Record: WS2 Ranch, LLC APN(s): 042-270-015, 042-240-005, and 042-260-020 DWR Parcel Number: YBSH-162 and YBSH-163 Approximate Acres: $493\pm$

First Written Offer (Govt. Code § 7267.2): January 24, 2022 Notice of Informational Hearing (CWC Procedures): March 24, 2022 Notice of RON Hearing (CCP § 1245.235): April 25, 2022

Conservation Easement Holder: United States Fish and Wildlife Service Notice of Intent to Acquire (CCP § 1240.055(c)): January 24, 2022 Notice of RON Hearing (CCP § 1240.055(c)): April 25, 2022





Removed from Today's Hearing



8E. Lynch Family Trust, et al.

Owner of Record: Sharon A. Campbell, Trustee of the Bypass Trust of the Sharon A. Campbell Living Trust; and Glenn H. Lynch and Elizabeth C. Lynch, Trustees of The Lynch Family Trust APN(s): 042-260-003 DWR Parcel Number: YBSH-140 Approximate Acres: 160±

First Written Offer (Govt. Code § 7267.2): January 24, 2022 Notice of Informational Hearing (CWC Procedures): March 24, 2022 Notice of RON Hearing (CCP § 1245.235): April 25, 2022



8F. Knaggs Ranch, LLC

Owner of Record: Knaggs Ranch, LLC **APN(s):** 057-130-012, 057-150-008, 057-160-001, 057-160-007, 057-170-001, 057-170-009 **DWR Parcel Number: YBSH-121 Approximate Acres:** 2,140±

First Written Offer (Govt. Code § 7267.2): January 24, 2022 Notice of Informational Hearing (CWC Procedures): March 24, 2022 Notice of RON Hearing (CCP § 1245.235): April 25, 2022

